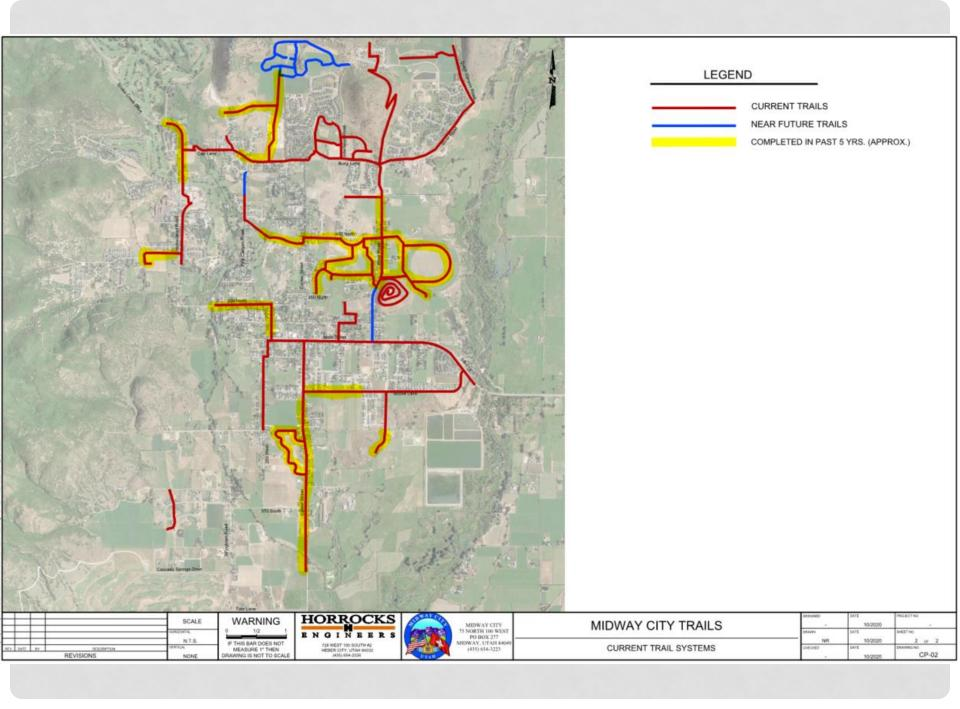
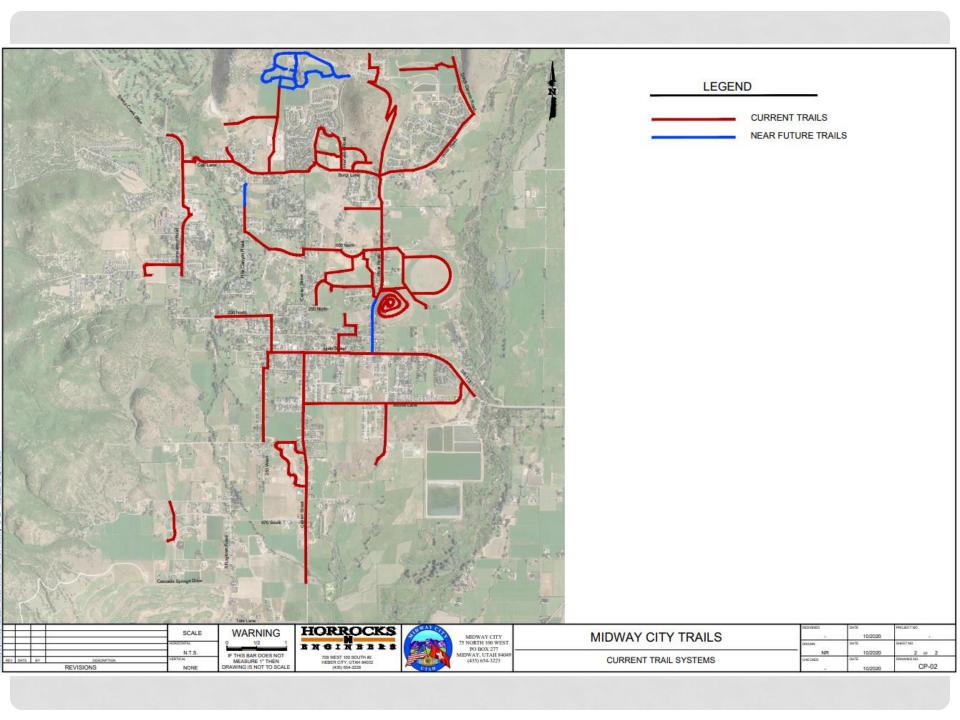
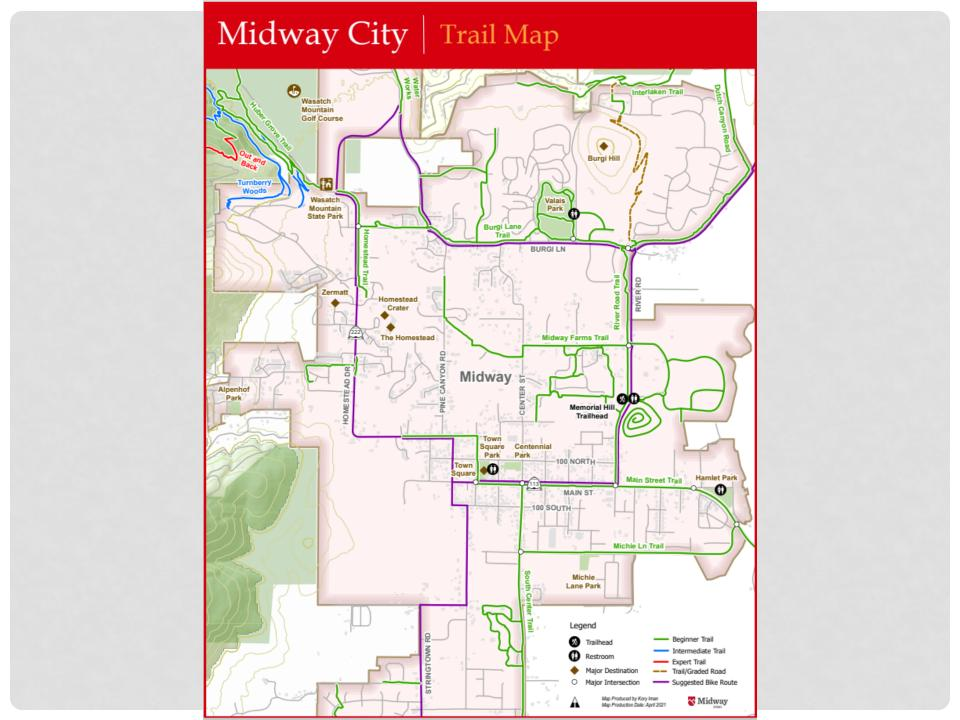
PARKS, TRAILS AND TREE COMMITTEE

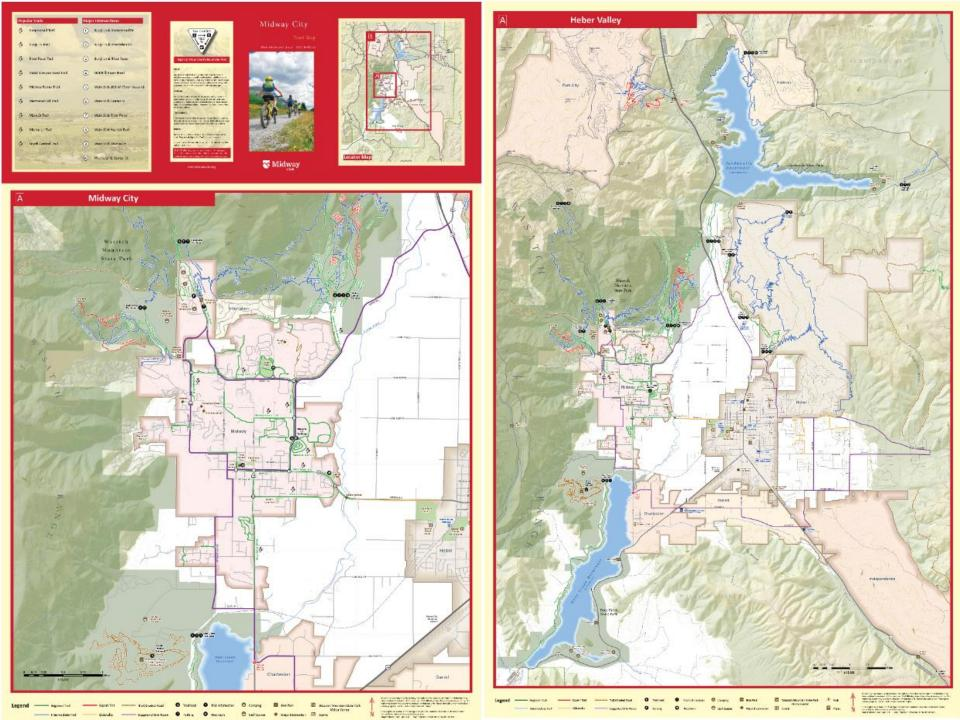
COUNCIL UPDATE












| New ID | Trail Group | Group Segme | Trail Location | Trail Width | Trail Length (LF) | Future Trail Length | * | V | Trail Construction Material Current | Onsite Notes: | Installed | Projected Instal | Responsibility | Last Maintenance | Last Main. Year | Next Maintenance | Next Main. Year | 2021 |
|--------|-----------------|----------------|---|-------------|----------------------|------------------------|----------|----------|--|--|-----------|---------------------|----------------|--------------------|--------------------|--------------------|--------------------|--------------------|
| A-1 | Alpenhof | 1 | Homestead Dr. to St. Prex | 6.00 | 460.00 | 0.00 | 460.00 | 0.00 | Asphalt | Attached Irail to Koadway,rumble | 20218 | | City | New Install | 2018 | Crack & Trail Seal | 2025 | |
| A-2 | Alpenhof | 2 | St. Prex East to St. Prex West | 6.00 | 1,185.00 | 0.00 | 1,185.00 | 0.00 | Asphalt | Detached Trail | 2018 | | City | New Install | 2018 | Crack & Trail Seal | 2021 | Crack & Trail Seal |
| BH-1 | Burgi Hill | 1 | Dutch Fields entrance to single track | 4.00 | 4,515.00 | 0.00 | | 4,515.00 | Natural - Single | Thistle problem on this section | 2007 | | City | | | | | |
| BH-2 | Burgi Hill | 2 | single track up through Burgi Hill Ranch | 4.00 | | 0.00 | | 0.00 | Natural - Single | | 2007 | | City | | | | | |
| BH-3a | Burgi Hill | 3a | Burgi Hill Ranch Center Trail | 8.00 | 1,600.00 | 0.00 | 1,600.00 | 0.00 | Asphalt | | 2010 | | City | Crack & Trail Seal | 2020 | Crack & Trail Seal | 2024 | |
| BH-3b | Burgi Hill | 3b | Burgi Hill Ranch to Park Connector Trail | 4.00 | 200.00 | 0.00 | | 200.00 | Natural - Single | | 2007 | | City | | | | | |
| BL-1a | Burgi Lane | 1a | Cari Lane Homestead to wooden bridge | 8.00 | 420.00 | 0.00 | 420.00 | 0.00 | Asphalt | Redone with Cari Lane | 2018 | | City | Crack & Trail Seal | 2020 | Crack & Trail Seal | 2022 | |
| BL-1b | Burgi Lane | 1b | Cari Lane hill portion | 8.00 | 350.00 | 0.00 | 350.00 | 0.00 | Asphalt | | 2004 | | City | Crack & Trail Seal | 2020 | Crack & Trail Seal | 2022 | |
| BL-1c | Burgi Lane | 1c | Cari Lane wood | 8.00 | 300.00 | 0.00 | 300.00 | 0.00 | Wood Boardwalk | sealed in | 2016 | | City | Wood-Seal | 2019 | Wood-Seal | 2024 | |
| BL-1d | Burgi Lane | 1d | Cari Lane Trail (shoulder) | 8.00 | 240.00 | 0.00 | 240.00 | 0.00 | Road Shoulder | | 2018 | | City | Crack & Trail Seal | 2020 | Crack & Trail Seal | 2022 | |
| BL-2a | Burgi Lane | 2a | Pine Canyon Rd (Springer View Dr to North Pine Canyon Rd). | 8.00 | 600.00 | 0.00 | 600.00 | 0.00 | Asphalt | Crack Seal, Seal Coat | 2016 | | City | Replacement | 2019 | Crack & Trail Seal | 2022 | |
| BL-2b | Burgi Lane | 2b | Burgi Lane (Canyon View Rd / Springer View Drive) | 8.00 | 720.00 | 0.00 | 720.00 | 0.00 | Asphalt | | 2019 | | City | Crack & Trail Seal | 2020 | Crack & Trail Seal | 2022 | |
| BL-3a | Burgi Lane | 3a | Burgi Lane (Valais Entrance To Canyon View Rd.). | 8.00 | 1,220.00 | 0.00 | 1,220.00 | 0.00 | Road Shoulder | Bike and walking lane part of the shoulder. | 2016 | | City | Crack & Trail Seal | 2020 | Crack & Trail Seal | 2022 | |
| BL-3b | Burgi Lane | 3b | Valais roundabout to shoulder trail | 8.00 | 440.00 | 0.00 | 440.00 | 0.00 | Asphalt | Repayed in 2019 | 2012 | | City | Replacement | 2019 | Crack & Trail Seal | 2022 | |
| BL-4 | Burgi Lane | 4 | Valais Park along Burgi | 8.00 | 1,130.00 | 0.00 | 1,130.00 | 0.00 | Asphalt | | 2012 | | City | Crack & Trail Seal | 2020 | Crack & Trail Seal | 2022 | |
| BL-5 | Burgi Lane | 5 | Burgi Lane (River Rd to Interlaken Rd) | 8.00 | 1,170.00 | 0.00 | 1,170.00 | 0.00 | Asphalt | | 2006 | | City | Crack & Trail Seal | 2020 | Crack & Trail Seal | 2022 | |
| BL-6 | Burgi Lane | 6 | Fitzgerald portion | 8.00 | 430.00 | 0.00 | 430.00 | 0.00 | Asphalt | | 2017 | | City | Crack & Trail Seal | 2020 | Crack & Trail Seal | 2022 | |
| CS-1 | Cascade Springs | 1 | Cascade at Shoulder Hollow (Public portion) | 8.00 | 1,500.00 | 0.00 | 1,500.00 | 0.00 | Asphalt | slurry sealed by HOA in 2017 | 2011 | | City | | | Crack & Trail Seal | 2021 | Crack & Trail Seal |
| DC-1a | Dutch Canyon | 1a | Round about to Dutch Fields entrance (along River Road) | 8.00 | 2,880.00 | 0.00 | 2,880.00 | 0.00 | Asphalt | Combination of Midway City & Dutch Fields | 2004 | | HOA-Public | Replacement | 2020 | Crack & Trail Seal | 2024 | |
| DC-1b | Dutch Canyon | 1b | Along River Rd. to Dutch Canyon | 8.00 | 960.00 | 0.00 | 960.00 | 0.00 | Asphalt | Combination of Midway City & Dutch Fields | 2004 | | HOA-Public | Replacement | 2020 | Crack & Trail Seal | 2024 | |
| DC-2a | Dutch Canyon | 2a | Dutch Canyon Road East of D Fields | 8.00 | 1,860.00 | 0.00 | 1,860.00 | 0.00 | Asphalt | needs Spot Repair 10 ft section, | 2004 | | City | Crack & Trail Seal | 2020 | Crack & Trail Seal | 2023 | |
| DC-2b | Dutch Canyon | 2b | Dutch Canyon Road above D Fields | 8.00 | 600.00 | 0.00 | 600.00 | 0.00 | Asphalt | | 2017 | | City | Crack & Trail Seal | 2020 | Crack & Trail Seal | 2023 | |
| DC-3a | Dutch Canyon | 3a | Dutch Canyon To entrance | 5.00 | 740.00 | 0.00 | 740.00 | 0.00 | Concrete Sidewalk | | 2017 | | City | N/A concrete | | N/A concrete | | |
| DC-3b | Dutch Canyon | 3b | Dutch Canyon middle | 8.00 | 1,280.00 | 0.00 | 1,280.00 | 0.00 | Asphalt | | 2017 | | City | New Install | 2017 | Crack & Trail Seal | 2021 | Crack & Trail Seal |
| HO-1 | Homestead | 1 | Cari Lane to Wasatch Mountain | 8.00 | 1,250.00 | 0.00 | 1,250.00 | 0.00 | Asphalt | Part of the 2019 Trail Grant | 2020 | | City | New Install | 2020 | Crack & Trail Seal | 2024 | |
| HO-2a | Homestead | 2a | Homestead Resort to Cari Ln. | 8.00 | 1,230.00 | 0.00 | 1,230.00 | 0.00 | Asphalt | Part of the 2020 Trail Grant | 2020 | | City | New Install | 2020 | Crack & Trail Seal | 2024 | |
| HO-2b | Homestead | 2b | Homestead - Kantons | 8.00 | 750.00 | 0.00 | 750.00 | 0.00 | Asphalt | | 2010 | | City | Crack & Trail Seal | 2020 | Crack & Trail Seal | 2024 | |
| HO-3a | Homestead | 3a | The gravel trail within the Homestead | | 1,320.00 | 1,320.00 | | 0.00 | Road Base / Gravel | | | ???? | City | | | | | |
| HO-3b | Homestead | 3b | Homestead - The Links | 8.00 | 570.00 | 570.00 | 570.00 | 0.00 | Asphalt | Needs to be redone(with Homestead) | 2006 | ???? | City | | | Crack & Trail Seal | 2025 | |
| HO-3c | Homestead | 3c | Vacant Field | | 1,200.00 | 1,200.00 | 1,200.00 | 0.00 | Asphalt | | | ???? | City | | | | | |
| HO-3d | Homestead | 3d | Wetland Field | | 1,500.00 | 1,500.00 | 1,500.00 | 0.00 | Asphalt | | | ???? | City | | | | | |
| MF-1a | Midway Farms | 1a | Within the Homestead | | 1,400.00 | 0.00 | 1,400.00 | 0.00 | Asphalt | | 1995 | | HOA-Private | | | | | |
| MF-1b | Midway Farms | 1b | Within Homestead Maintenance Acc. | | 700.00 | 0.00 | 700.00 | 0.00 | Asphalt | | 1995 | | HOA-Private | | | | | |
| | | | | | | | | | | | | | | | | | | |









ALPENHOF PARK MIDWAY CITY

CONCEPTUAL PLAN



DESIGN BY: BMN DATE: 22 JUNE 2021 DRAWN BE: BMN BEV:

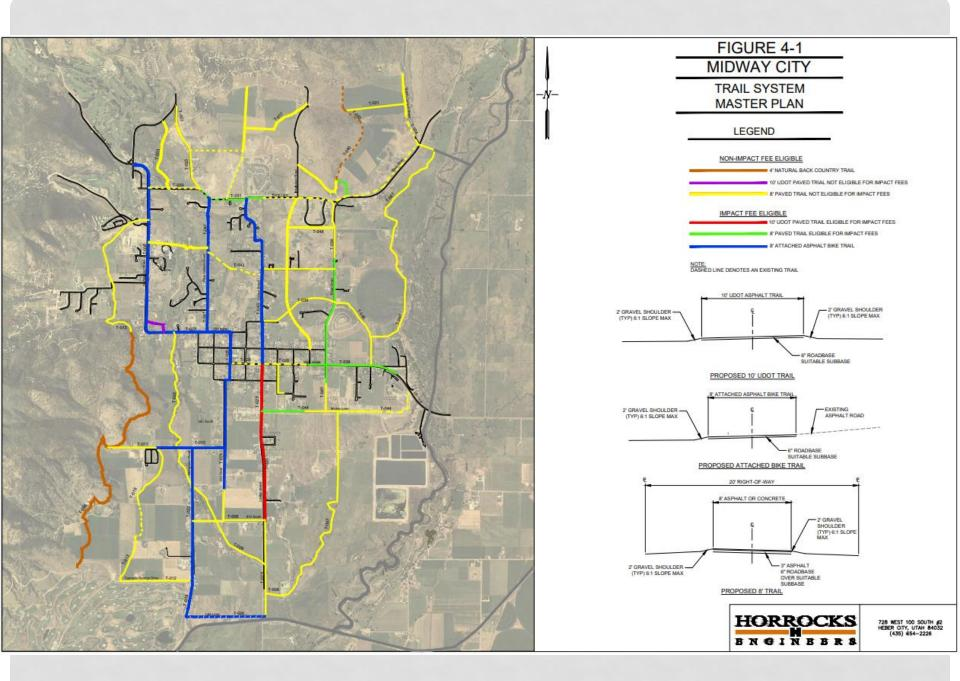


2020 Tree City USA

General Plan

of Midway City





MIDWAY CITY - Park Plan Legend MOUNTAINLAND Midway Growth Boundary Existing Parks Potential Area for a Park Midway City Boundary Water Body