Midway City Council 3 October 2023 Regular Meeting

Springer One Lot Subdivision / Preliminary & Final Approval



CITY COUNCIL MEETING STAFF REPORT

DATE OF MEETING: October 3, 2023

NAME OF PROJECT: Springer Subdivision

NAME OF APPLICANT: Berg Engineering

OWNER: Jerry R Springer Trust

AGENDA ITEM: Preliminary/Final Approval

LOCATION OF ITEM: 741 North 200 East

ZONING DESIGNATION: R-1-22

ITEM: 13

Berg Engineering, agent for Jerry R Springer Trust, is proposing preliminary/final approval of a Small-Scale Subdivision to be known as Springer Subdivision. The proposal contains one lot on 0.92 acres. The property is located at 741 North 200 East and is in the R-1-22 zone.

BACKGROUND:

This request is for preliminary/final approval of a small-scale subdivision on 0.92 acres that will contain one lot. The proposed lot will obtain frontage along 200 East. The property is in the R-1-22 zone which is primarily a residential zone. The lot complies with the minimum requirements of frontage, width, and acreage for a lot in the R-1-22 zone. The applicant is responsible to install all the required infrastructure for the

proposed subdivision. There is a sewer main and a culinary water main that have been recently installed under 200 East to service the Ameyalli Resort and laterals have been installed to service the proposed lot as part of that construction.

The applicant has not identified any sensitive lands that are in the subdivision area.

LAND USE SUMMARY:

- 0.92-acre parcel
- R-1-22 zoning
- Proposal contains one lot
- Site of a future dwelling or any other permitted and conditional uses that are allowed in this zone
- Frontage on 200 East
- The lot is connected to the Midway Sanitation District's sewer line, Midway City's culinary water line, and will connect to Midway Irrigation Company's secondary water line

ANALYSIS:

Culinary and Sewer Mains – There is a sewer main and a culinary water main that have been recently installed under 200 East to service the Ameyalli Resort and laterals have been installed to service the proposed lot as part of that construction.

Secondary Water Connection – The property will be connected to Midway Irrigation Company's water system. A secondary water meter will need to be installed as part of the subdivision approval process.

Sensitive Lands – The applicant has not identified any sensitive land that is in the subdivision area and staff has not identified any sensitive land while visiting the site.

Setbacks – Any future construction will need to comply with the setback requirements for the R-1-22 zone.

Fire Flow - A fire hydrant will need to be located within 500' of all future structures, measured by the route of a fire hose from the fire hydrant to the future dwelling and future accessory structure sites.

Access – The proposed lot has frontage and direct access from 200 East which is currently being reconstructed.

PLANNING COMMISSION RECOMMENDATION:

Motion: Commissioner Simons: I make a motion that we recommend Approval of the preliminary/final application of a Small-Scale Subdivision to be known as Springer Subdivision. The proposal contains one lot on 0.92 acres. The property is located at 741 North 200 East and is in the R-1-22 zone. And we accept the findings in the staff report.

Seconded: Commissioner Lineback

Chairman Nicholas: Any discussion on the motion?

Chairman Nicholas: All in favor.

Ayes: Commissioners: Ream, Lineback, Osborne, Wardle, and Simons

Nays: None Motion: Passed

WATER BOARD RECOMMENDATION:

The Water Board has not yet reviewed this proposal. This item is scheduled to be reviewed during their meeting on October 2, 2023. A Water Board recommendation is required before the City Council reviews the proposal.

POSSIBLE FINDINGS:

- The proposed lot does meet the minimum requirements for the R-1-22 zoning district.
- The proposal does meet the intent of the General Plan for the R-1-22 zoning district.
- The applicant will be required to install or bond for all unfinished required improvements prior to the plat being recorded.
- The duration of Preliminary/Final Approval shall be for one year from the date of approval of the development by the City Council. If the Final Plat is not recorded with the County Recorder within the one-year period of time, the development's approval shall be voided, and both Preliminary and Final Approvals must be reobtained to reinstate the project, unless, upon request by the applicant and on a showing of extenuating circumstances, the City Council extends the time limit for plat recording, with or without conditions. No more than three one-year extensions will be allowed. The granting or denying of any extension, with or

without conditions, is within the sole discretion of the City Council, and an applicant has no right to receive such an extension.

ALTERNATIVE ACTIONS:

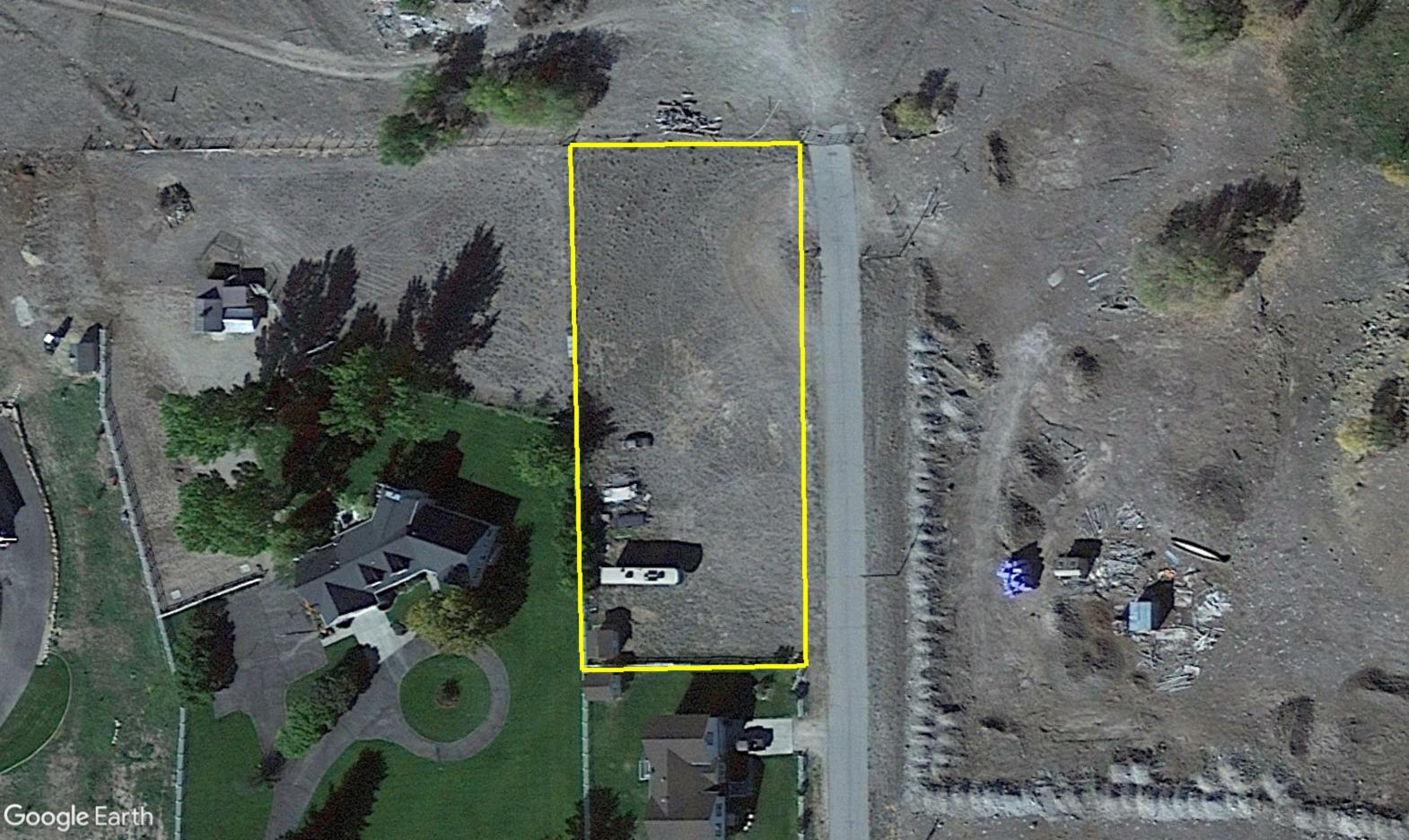
- 1. <u>Approval (conditional)</u>. This action can be taken if the City Council finds the proposal complies with the requirements of the Land Use Code.
 - a. Accept staff report
 - b. List accepted findings
 - c. Place condition(s) if needed
- 2. <u>Continuance</u>. This action can be taken if the City Council finds that there are unresolved issues.
 - a. Accept staff report
 - b. List accepted findings
 - c. Reasons for continuance
 - i. Unresolved issues that must be addressed
 - d. Date when the item will be heard again
- 3. <u>Denial</u>. This action can be taken if the City Council finds that the request does not comply with the ordinance.
 - a. Accept staff report
 - b. List accepted findings
 - c. Reasons for denial

PROPOSED CONDITIONS:

1. None







Midway City Corporation

Mayor: Celeste T. Johnson
City Council Members
Lisa Orme • Jeffery Drury
J.C. Simonsen • Steve Dougherty
Kevin Payne



75 North 100 West P.O. Box 277 Midway, Utah 84049

Phone: 435-654-3223 Fax: 435-654-4120 midwaycityut.org

September 12, 2023

Midway City Attn: Michael Henke 75 North 100 West Midway, Utah 84049 (Sent via e-mail)

Subject: Springer Small Scale Subdivision – Preliminary & Final Review

Dear Michael:

The Midway Engineering department recently reviewed the above development plans for Preliminary/Final Approval. The proposed development is located near 741 North and 200 East. The entire development contains 0.92 acres and contains 1 lot. The following comments should be addressed with Final approval.

Water

The proposed development will be served from the Gerber Mahogany Springs zone.

Irrigation

The lot will be served by pressurized irrigation.

Roads

• 200 East will be built as part of the Phase 1 Ameyalli Resort. 200 Ease will be a public road.

Trails

• A trail will be built across the road as part of the Phase 1 Ameyalli Resort,

Storm Drain

• The existing shoulder and swell will contain the storm drain.

Sincerely.

Wesley Johnson, P.

Midway City Engineer

cc: Berg Engineering (sent via email)

Our vision for the City of Midway is to be a place where citizens, businesses and civic leaders are partners in building a city that is family-oriented, aesthetically pleasing, safe, walkable and visitor friendly. A community that proudly enhances its small-town Swiss character and natural environment, as well as remaining fiscally responsible.

Midway City Corporation

Mayor: Celeste T. Johnson
City Council Members
Lisa Christen • Jeffery Drury
J.C. Simonsen • Steve Dougherty
Kevin Payne



75 North 100 West P.O. Box 277 Midway, Utah 84049 Phone: 435-654-3223 Fax: 435-654-4120

midwaycityut.org

Springer Subdivision Final Approval

September 5, 2023

Michael Henke Midway City Planning Director,

I have reviewed the final plans for Springer Subdivision for compliance with the 2018 International Fire Code (2018 IFC). The proposed plan meets the fire code requirements in the 2018 IFC including Appendix D for fire apparatus access. I have no fire code concerns with these preliminary plans that have already been approved by the Midway City Planning Commission and are now awaiting preliminary approval from the Midway City Council.

Tex R. Couch CBO/MCP

Midway City Building Official/Fire Marshal

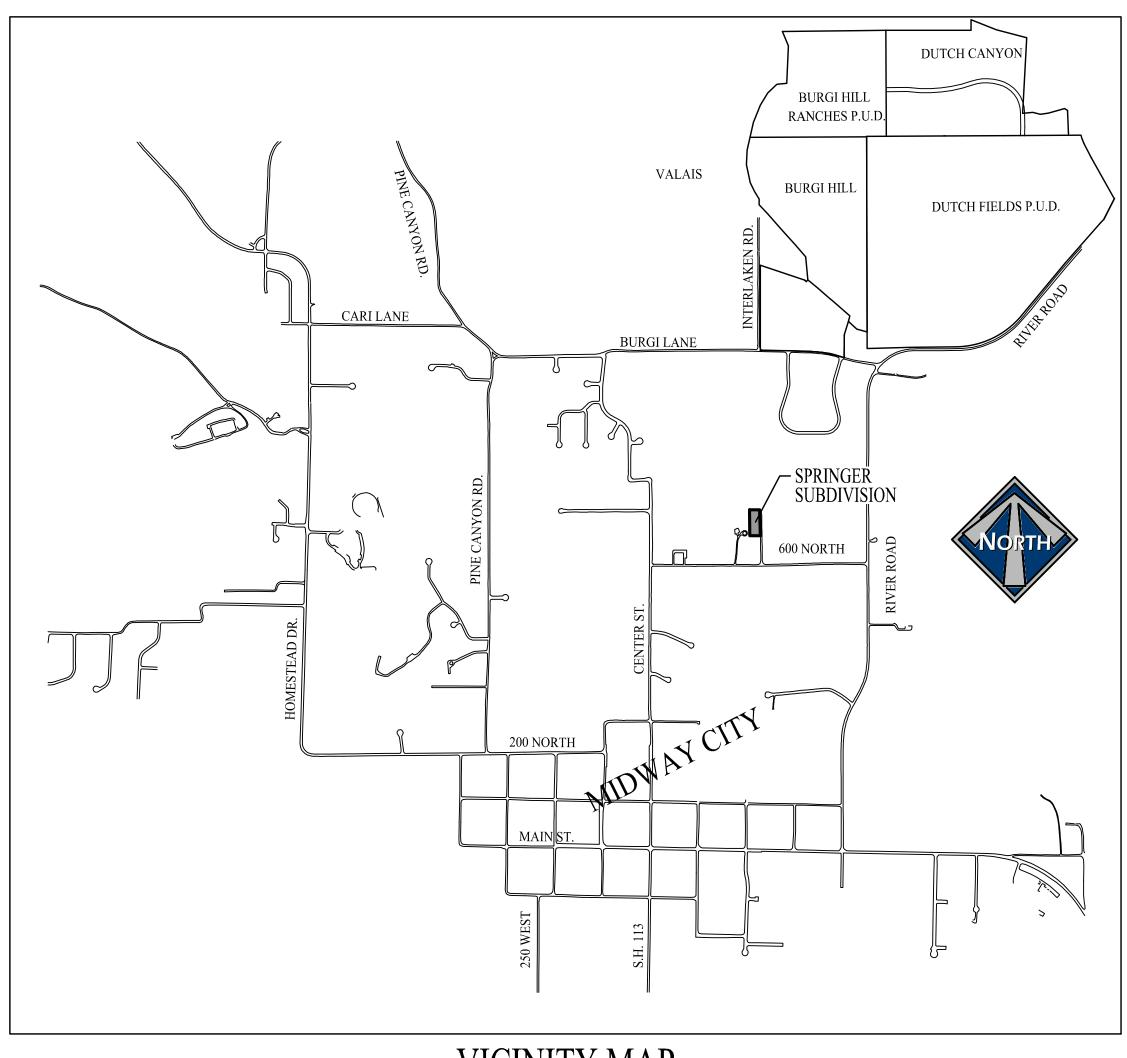
75 West 100 North Midway, Utah 84049

tcouch@midwaycityut.org

(435)654-3223 Ext. 107

SPRINGER SUBDIVISION A SMALL SCALE SUBDIVISION

PRELIMINARY & FINAL PLANS



VICINITY MAP

SHEET INDEX

- **EXISTING CONDITIONS**
- 200 EAST\WELLNESS DRIVE PLAN & PROFILE 0+00 10+00 (FROM AMEYALLI APPROVED PLANS)
 - UTILITY PLAN
- SEWER CONSTRUCTION DETAILS
- WATER AND PRESSURIZED IRRIGATION CONSTRUCTION DETAILS

THIS DOCUMENT IS INCOMPLETE AND IS RELEASED TEMPORARILY FOR INTERIM REVIEW ONLY. IT IS NOT INTENDED FOR CONSTRUCTION, BIDDING, OR PERMIT PURPOSES. PAUL D. BERG P.E. SERIAL NO. <u>295595</u>

DATE: 21 JUL 2023

JERRY SPRINGER SPRINGER SUBDIVISION

COVER



<u>LEGEND</u>



WETLANDS (3.75 ACRES)

HOT POT/CRATER SENSITIVÉ LANDS (3.52 ACRES)

-----EXW ----- EXISTING WATER ----- EXSS ----- EXISTING SEWER ----- EXPL ----- EXISTING PRESSURIZED IRRIGATION


------ 8"WTR ------ APPROVED WATER BEING CONSTRUCTED ------ 8"SS ------ APPROVED SEWER BEING CONSTRUCTED

------ 6"PI ------ APPROVED PRESSURIZED IRRIGATION BEING CONSTRUCTED

<u>BLUE STAKE NOTE:</u> LOCATION OF EXISTING UTILITIES SHOWN ON PLAN ARE APPROXIMATE AND MAY BE INCOMPLETE. CONTRACTOR IS RESPONSIBLE FOR BLUE STAKING OF UTILITIES.

> THIS DOCUMENT IS INCOMPLETE AND IS RELEASED TEMPORARILY FOR INTERIM REVIEW ONLY. IT IS NOT INTENDED FOR CONSTRUCTION, BIDDING, OR PERMIT PURPOSES. PAUL D. BERG P.E.

SERIAL NO. <u>295595</u> DATE: 21 JUL 2023

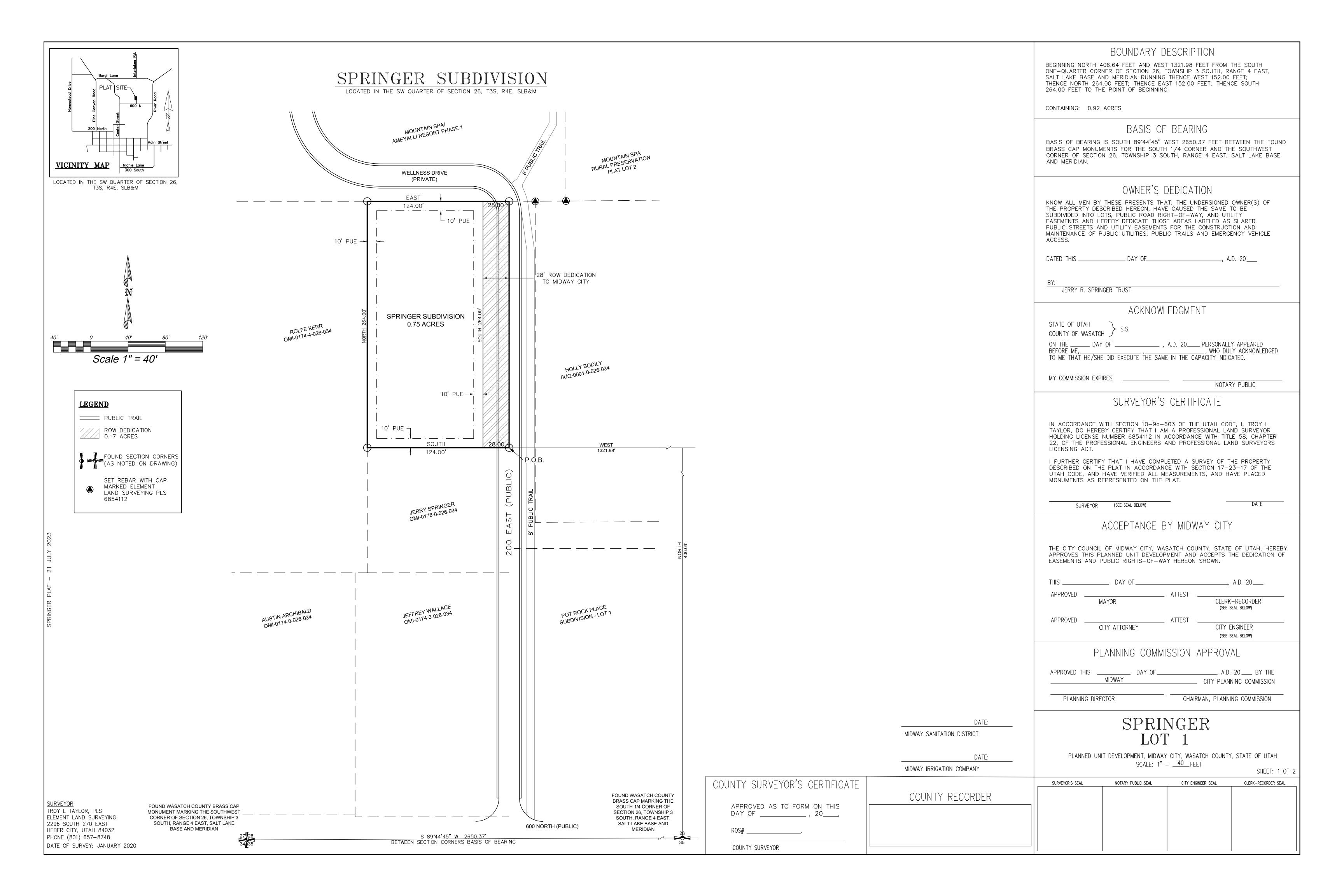


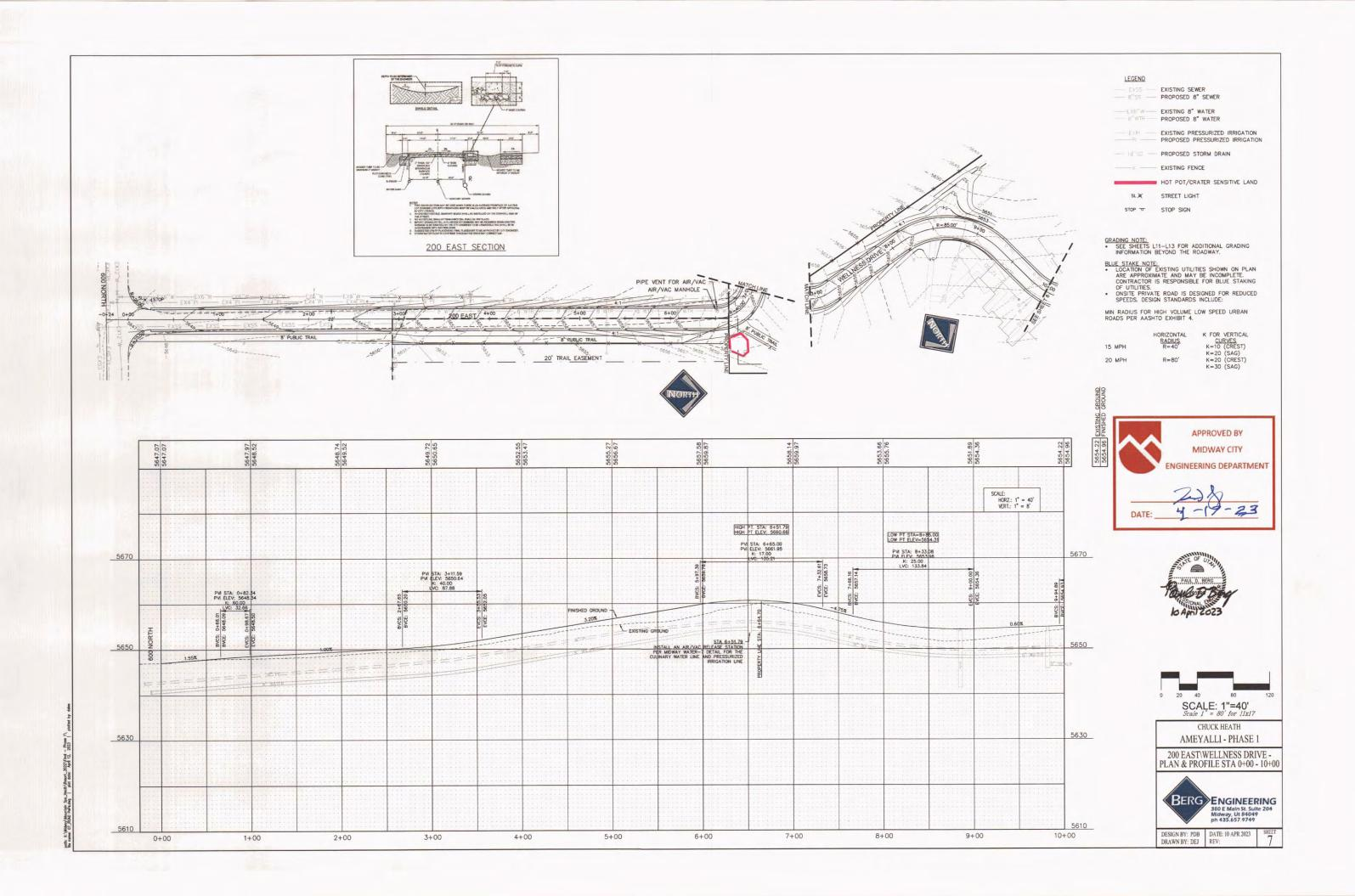
SCALE: 1"=50' Scale 1" = 100' for 11x17

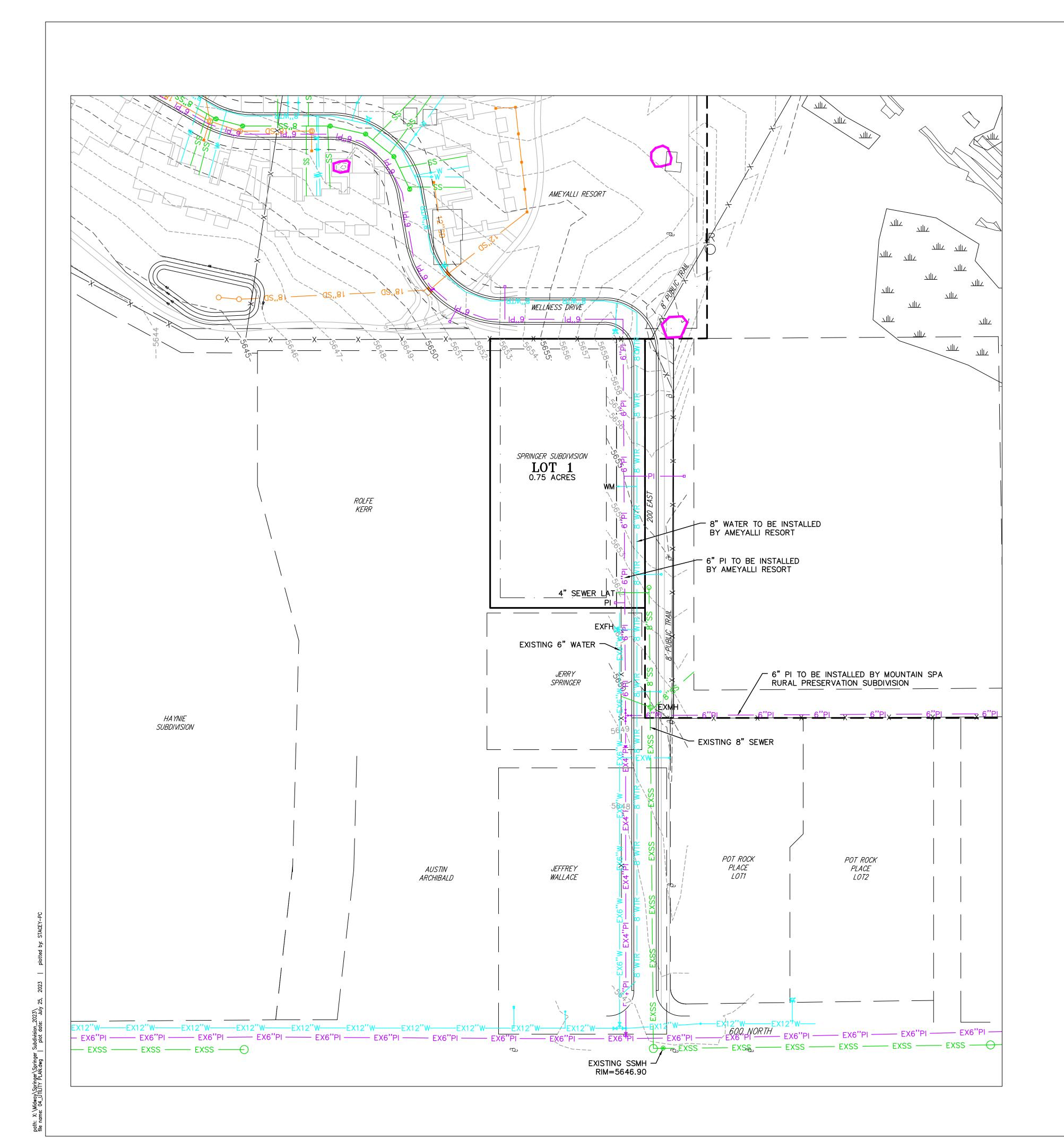
JERRY SPRINGER SPRINGER SUBDIVISION

EXISTING CONDITIONS









<u>LEGEND</u>

WETLANDS (3.75 ACRES) HOT POT/CRATER SENSITIVÉ LANDS (3.52 ACRES) EXISTING WATER —— EXSS —— EXISTING SEWER —— EXPI —— EXISTING PRESSURIZED IRRIGATION —— 8"WTR —— PROPOSED WATER BEING CONSTRUCTED —— 8"SS —— PROPOSED SEWER BEING CONSTRUCTED —— 6"PI —— PROPOSED PRESSURIZED IRRIGATION BEING CONSTRUCTED

UTILITY PLAN NOTES:

1. 200 EAST 6" PI TO BE INSTALLED BY AMEYALLI.

2. 200 EAST 8" WATER TO BE INSTALLED BY AMEYALLI. 3. WATER SERVICE AND PRESSURIZED IRRIGATION SERVICE TO BE INSTALLED BY AMEYALLI CONTRACTOR, BUT PAID FOR BY THE DEVELOPER OF THE SPRINGER SUBDIVISION.

LOCATION OF EXISTING UTILITIES SHOWN ON PLAN ARE APPROXIMATE AND MAY BE INCOMPLETE. CONTRACTOR IS RESPONSIBLE FOR BLUE STAKING OF UTILITIES.

- CULINARY WATER NOTES:

 ALL CULINARY WATER IMPROVEMENTS SHALL MEET MIDWAY CITY STANDARDS AND SPECIFICATIONS.
- ALL CULINARY WATER MAIN SHALL BE AWWA C900 DR18 BLUE PIPE.

SEWER NOTES:

 ALL SEWER LATERALS ARE 4". ALL SEWER IMPROVEMENTS SHALL MEET MIDWAY SANITATION DISTRICT STANDARDS AND SPECIFICATIONS.

POWER, GAS AND PHONE NOTE:

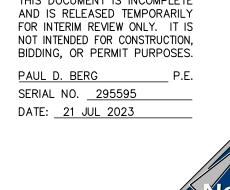
OWNER AND CONTRACTOR ARE RESPONSIBLE TO OBTAIN THE FINAL DESIGN FOR POWER, GAS AND PHONE UTILITIES FROM

- THE UTILITY COMPANIES. CONTRACTOR IS RESPONSIBLE TO DETERMINE THE POT ROCK TRENCHING NEEDED FOR EACH UTILITY COMPANY TO INSTALL
- THEIR LINES. CONTRACTOR IS RESPONSIBLE TO COORDINATE POWER, GAS AND PHONE UTILITY TRENCHES TO THE LOT. ONLY LOCATIONS FOR WATER, SEWER AND IRRIGATION ARE SHOWN

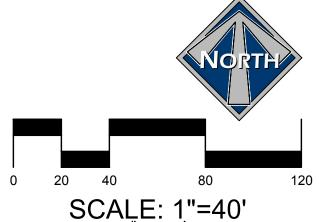
ON THIS PLAN. PRESSURIZED IRRIGATION NOTES:

 ALL PRESSURIZED IRRIGATION IMPROVEMENTS SHALL MEET MIDWAY IRRIGATION COMPANY STANDARDS AND SPECIFICATIONS.

 ALL PRESSURIZED IRRIGATION MAIN SHALL BE AWWA C900 DR18 PURPLE PIPE.



THIS DOCUMENT IS INCOMPLETE

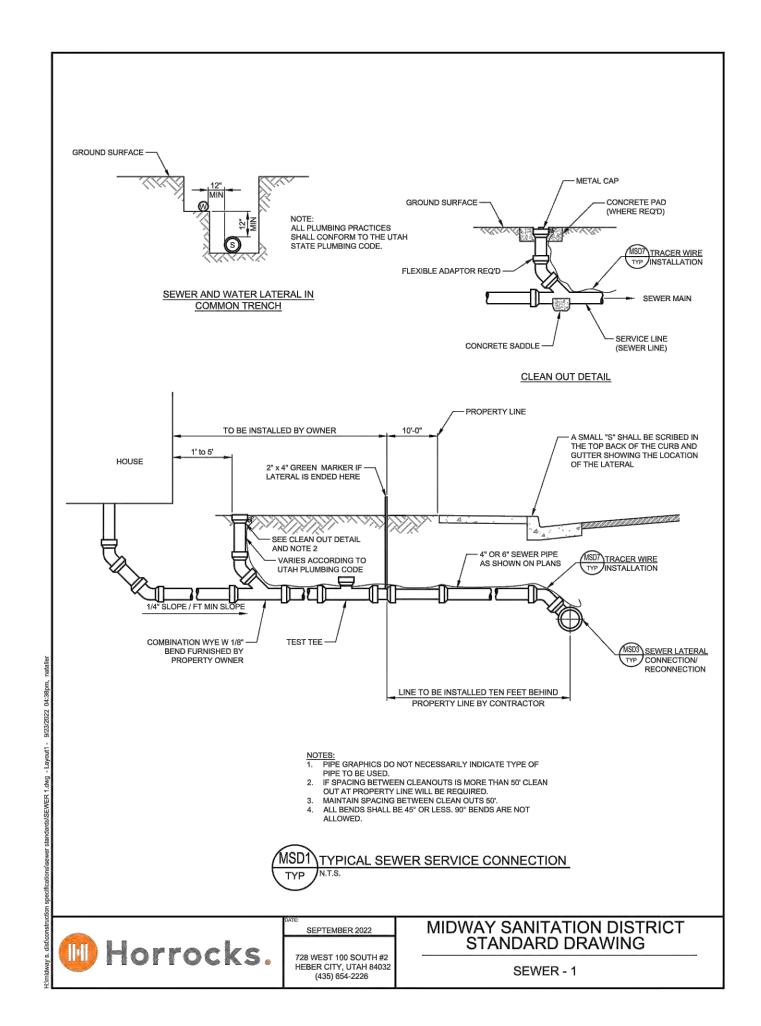


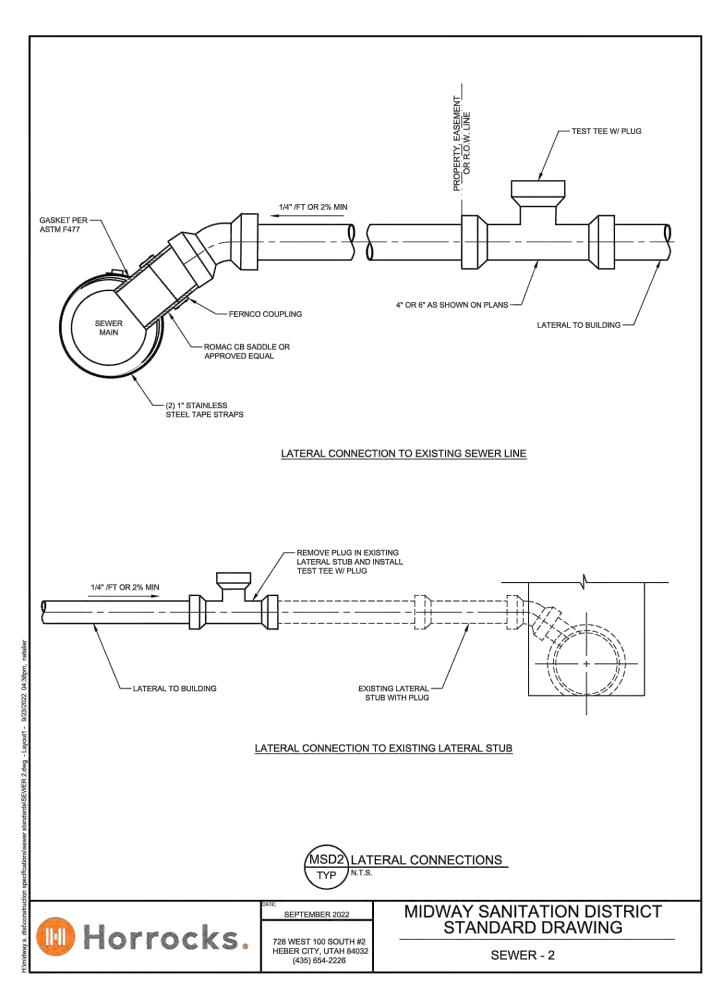
Scale 1" = 80' for 11x17 JERRY SPRINGER

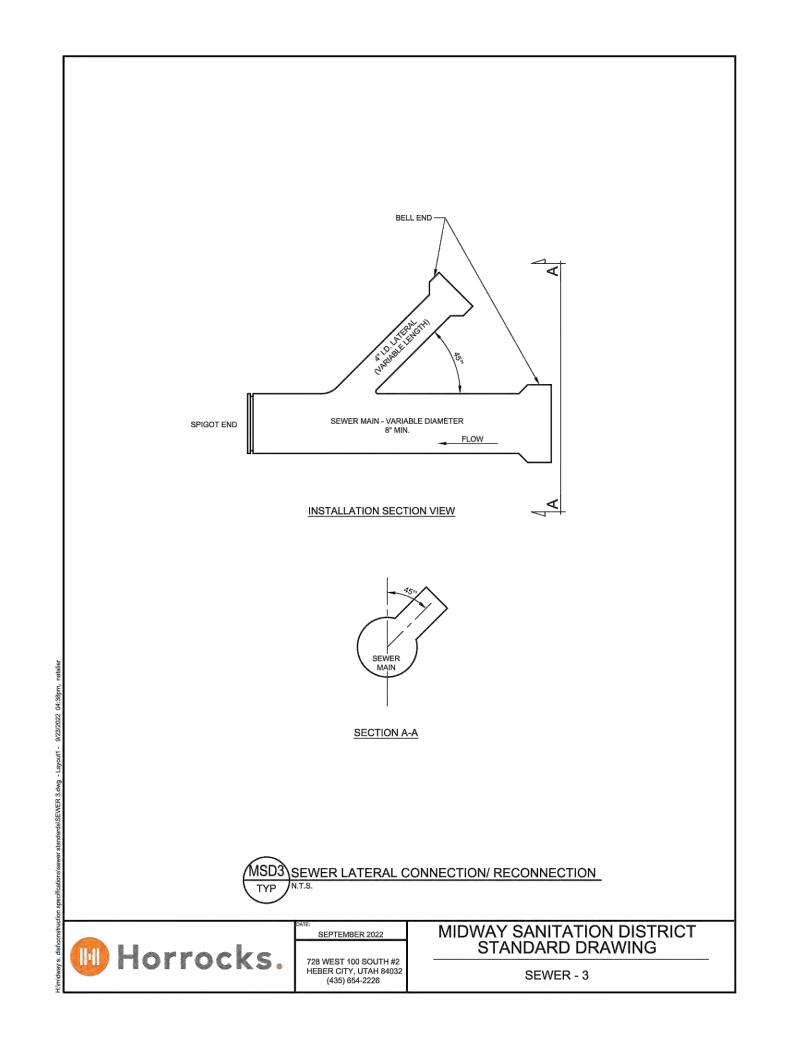
SPRINGER SUBDIVISION

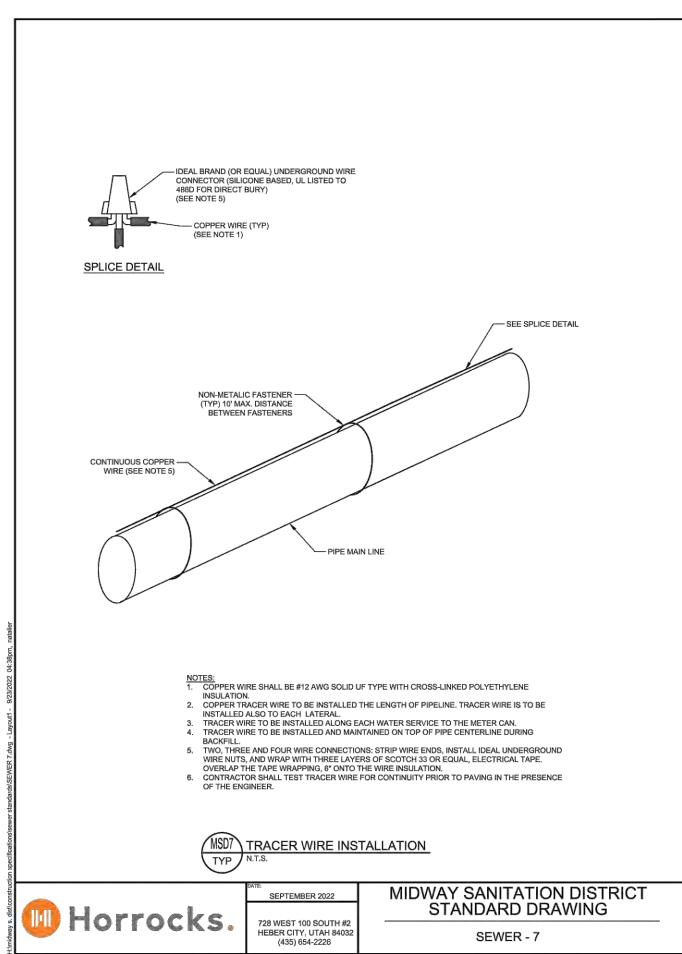
UTILITY PLAN

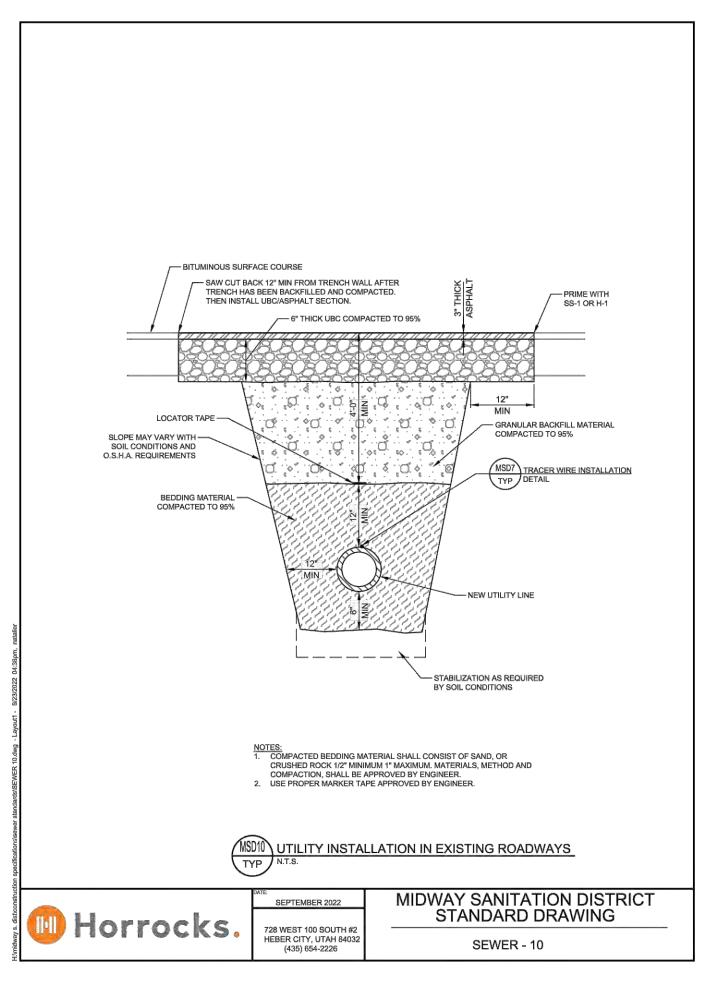








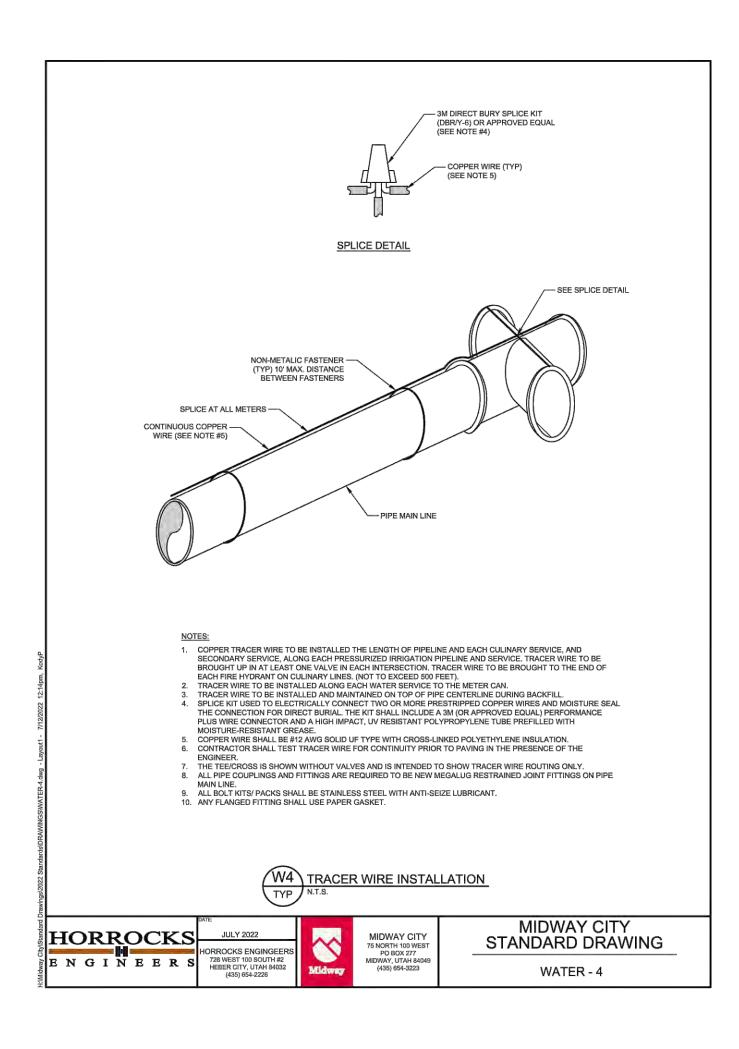


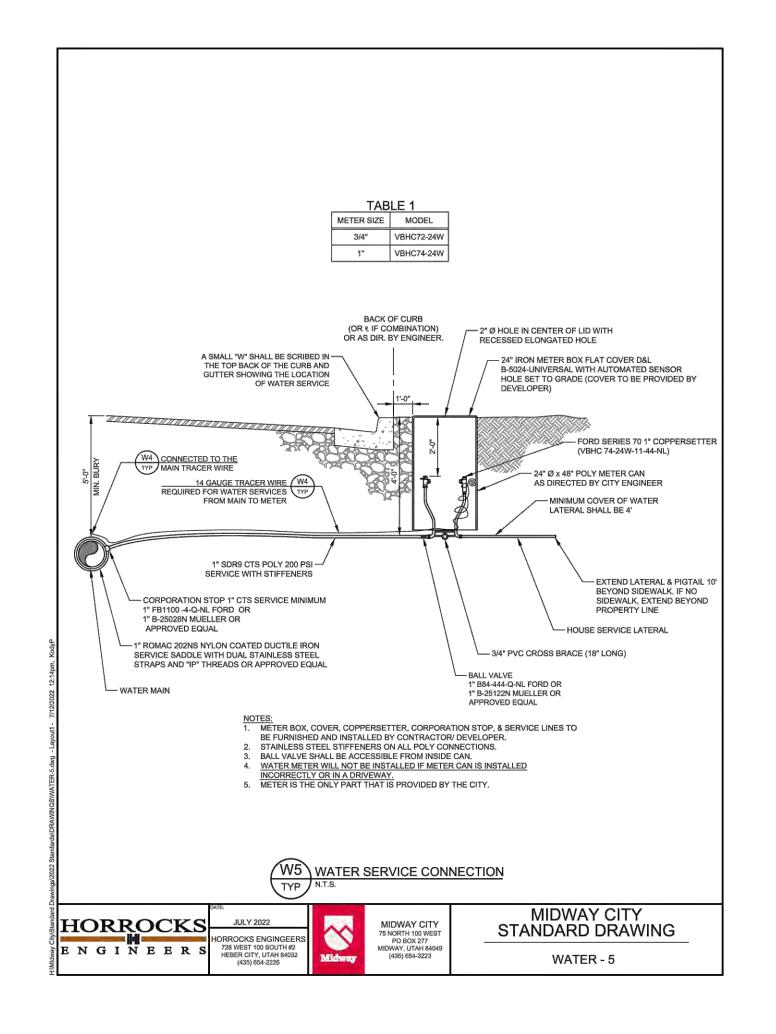


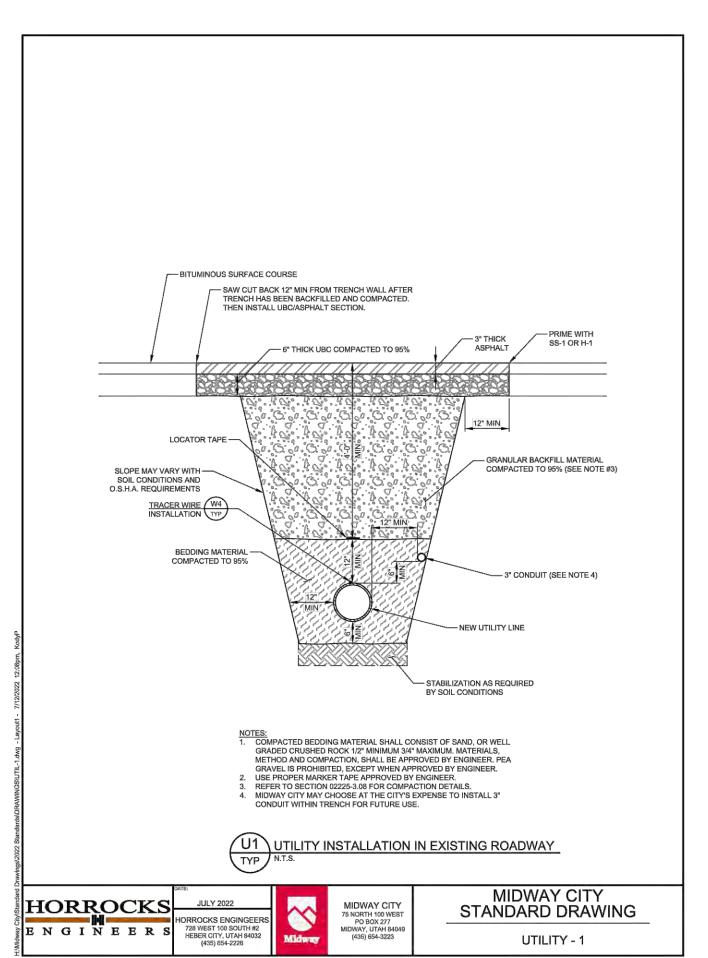


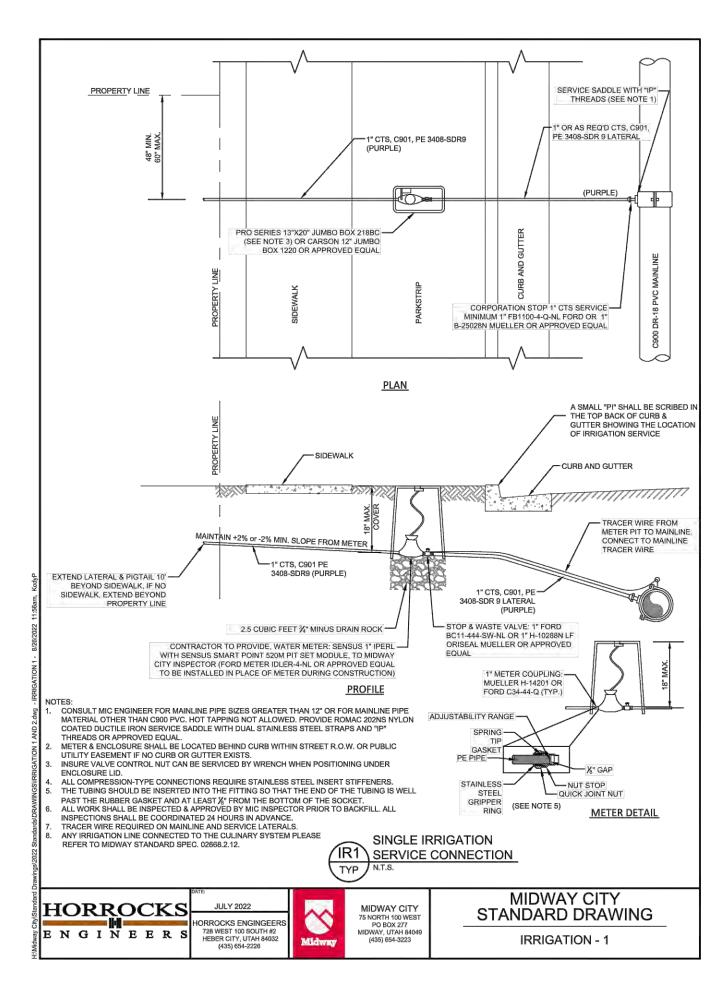
CONSTRUCTION DETAILS













WATER & PI CONSTRUCTION DETAILS

