Midway City Council 3 October 2023 Regular Meeting

White Acres PUD / Final Approval



#### CITY COUNCIL MEETING STAFF REPORT

**DATE OF MEETING:** October 3, 2023

**NAME OF PROJECT:** White Acres Planned Unit Development

NAME OF APPLICANT: Midway Meadows Ranch LLC

**AUTHORIZED REPRESENTATIVE:** Berg Engineering

**AGENDA ITEM:** White Acres PUD Final

**LOCATION OF ITEM:** 500 North Whitaker Farm Way

**ZONING DESIGNATION:** RA-1-43

#### **ITEM: 9**

Berg Engineering, agent for Midway Meadows Ranch LLC, is proposing final approval of White Acres Planned Unit Development. The proposal contains six building pads on 1.96 acres. The property is located at 500 Whitaker Farm Way and is in the RA-1-43 zone.

#### **BACKGROUND:**

Berg Engineering, agent for Midway Meadows Ranch LLC, is requesting final approval of White Acres Planned Unit Development (PUD). White Acres includes six building pads on 1.96 acres that will front on Whitaker Farm Way next to the Whitaker Farm subdivision. There will not be any new road construction with the development, only the requirement to install sewer and water laterals for of the six building pads. The ability for the applicant to apply for approval of the PUD is based on the Whitaker Farm Annexation Agreement.

The Whitaker Farm annexation was approved on November 8, 2017. The annexation included 164.22 acres, of which approximately 100 acres were owned by the Whitaker family. The annexation agreement divided the Whitaker property into three separate development parcels. One parcel was 80 acres and would become the Whitaker Farm subdivision which included 50 lots and almost 20 acres of open space. The second parcel, currently where the Whitaker home is located, is 14 acres and could either be developed as a four-lot standard subdivision or a 12 pad PUD. The third parcel is about six-acres and can be developed as a Rural Preservation subdivision. The annexation agreement states the following:

Limitation on number of lots and location of lots on Whitaker Parcel: The parcel of property from the existing Whitaker driveway north to the north access road as shown on the Annexation Concept Plan shall be referred to as Whitaker Parcel. The Whitaker Parcel may be further subdivided by the property owner as follows: either a) a maximum of four total residential building lots (with one of the lots including the existing Whitaker home), with no location restrictions except compliance with the required 100 foot setback from River Road, and compliance generally with the lot size and set-backs for lots in the RA-1-43 zone; or b) a planned unit development of no more than 12 units, that may be built no closer to River Road than the west side of the existing Whitaker Residence, and clustered generally to the north and west (east) of the Whitaker Residence. If Whitaker chooses to build a PUD it will be required that the PUD units be made members of the HOA established on the Development Parcel. Further, Whitaker desires to reserve the right to change the use of his existing residence, into a commercial bed and breakfast, which is a conditional use in the agreed zone. The City agrees that a Bed and Breakfast shall be approved, but shall require Whitaker to apply for a conditional use permit, and comply with all requirements set forth in the code at the time of application to approve such use.

White Acres is a proposal for six of the possible 12 PUD pads that are allowed per the annexation agreement.

#### LAND USE SUMMARY:

- RA-1-43
- 6 building pads
  - o 12 PUD pads are allowed on the 14-acre Whitaker parcel per the annexation agreement
- 19.9 acres of open space (dedicated in Whitaker Farms)

- Pads front on Whitaker Farm Way (public)
- Pads will connect to the Midway Sanitation District sewer and to the City's culinary water line.
- No sensitive lands have been identified

#### **ANALYSIS:**

Open Space – 19.9 acres of open space have been dedicated to the Whitaker Farms annexation area. Whitaker Farms covers 80 acres which would have required 12 acres of open space (15% requirement for a standard subdivision). The Whitaker development parcel covers 14 acres and would require seven acres (50% requirement for a PUD). The total open space required by the code for the two types of subdivisions on the property is 19 acres which has been met with the 19.9 acres that have already been dedicated. The annexation agreement also includes a 6-acre museum parcel that may be developed as a Rural Preservation subdivision which does not require open space.

*Density* – Six pads are proposed with this application. Potentially a maximum of 12 building pads may be approved.

Location of PUD Pads —The PUD pads must be located generally to the north and east of the Whitaker residence. This requirement is to preserve an open view from River Road to the east.

*Access* – The access for the six building pads will be directly from Whitaker Farm Way.

Sensitive Lands – No sensitive lands have been identified in the application area.

*HOA* – The PUD units are required to be members of the Whitaker Farms HOA as per the annexation agreement. The applicant and the Whitaker Farms HOA would rather the units in White Acres not be members of the Whitaker Farms HOA. For this to happen, the annexation agreement would ne to be amended. One of the reasons why this provision was included in the annexation agreement was to assure proper maintenance of any private roads in the PUD. With this proposal, there are no private roads included. The applicant would rather White Acres PUD had its own HOA that would maintain the landscaping around the six units. The City Council has indicated that it will consider this option, so the applicant has applied to amend the annexation agreement.

Setbacks – The PUD code in the RA-1-43 zone requires a 100' setback from the peripheral boundary of the PUD. All the units are setback at least 100' from the edge of the 14-acre Whitaker parcel as described in the annexation agreement. The front setbacks for the pads must be at least 30' but the developer is providing a minimum front setback of 45'. Front setbacks must be staggered, and the pads have been staggered and comply with the code.

*Height of structures* – Structures cannot exceed 35' in height measured from natural grade.

Landscaping Plan – A detailed landscaping plan has been submitted which shows irrigated areas, ground covers, and types and quantities of trees. The code requires 15 trees per acre for non-hard-surface common areas. Based on the plan, 21 trees are required and are included in the landscaping plans.

Building pad size limitations – The code allows a maximum area of a building pad in a PUD to 3,000 square feet. The six building pads are all less than 3,000 square feet.

Building Pad Limited Common Area – Building pads may have a limited common area attached to each pad. The limited common area may be a maximum of 750 square feet, and the maximum depth of the limited common area is 15'. This area may be used for a pergola, covered deck, hot tub, courtyard, or other similar type feature. The maximum height of any improvements in the limited common area is 15' measured from natural grade. This area may not contain any enclosed living space. The limited common area shall be located to the side or rear of the building pad.

#### PLANNING COMMISSION RECOMMENDATION:

**Motion:** Commissioner Simons: I make a motion that we recommend approval of the final application for White Acres Planned Unit Development. The proposal contains 6 building pads on 1.96 acres. The property is located at 500 Whitaker Farm Way and is in the RA-1-43 zone. We approve the staff findings in the staff report and the listed condition in the staff report.

Seconded: Commissioner Ream

**Chairman Nicholas**: Any discussion on the motion?

Chairman Nicholas: All in favor.

Ayes: Commissioners: Ream, Lineback, Osborne, and Simons

Nays: None

**Abstained:** Wardle **Motion**: Passed

#### WATER BOARD RECOMMENDATION:

The Water Advisory Board reviewed the proposal during their June 5<sup>th</sup> meeting. The Water Board has recommended that 8.91 acre feet should be dedicated to cover the secondary and culinary water requirements for the proposal. This calculation is based on the following information:

- 1.96-acre parcel (85,377.6 sq. ft.)
  - Impervious area for dwelling, accessory structures, hard surfaces
    - 0.51 acres (22,215.6 sq. ft.)
    - 0.08 acres (3,600 sq. ft.) driveways
  - Irrigated acreage
    - 1.37 acres x 3 = 4.11 acre feet
- 6 culinary connections for new dwellings
  - 4.8 acre feet
- 8.91 acre feet requirement

#### **POSSIBLE FINDINGS:**

- The Whitaker Farms Annexation Agreement allows the property to be developed into a 12-unit PUD.
- The proposed plan complies with the density and location requirements as described in the annexation agreement.
- The proposal complies with the requirements of the code.

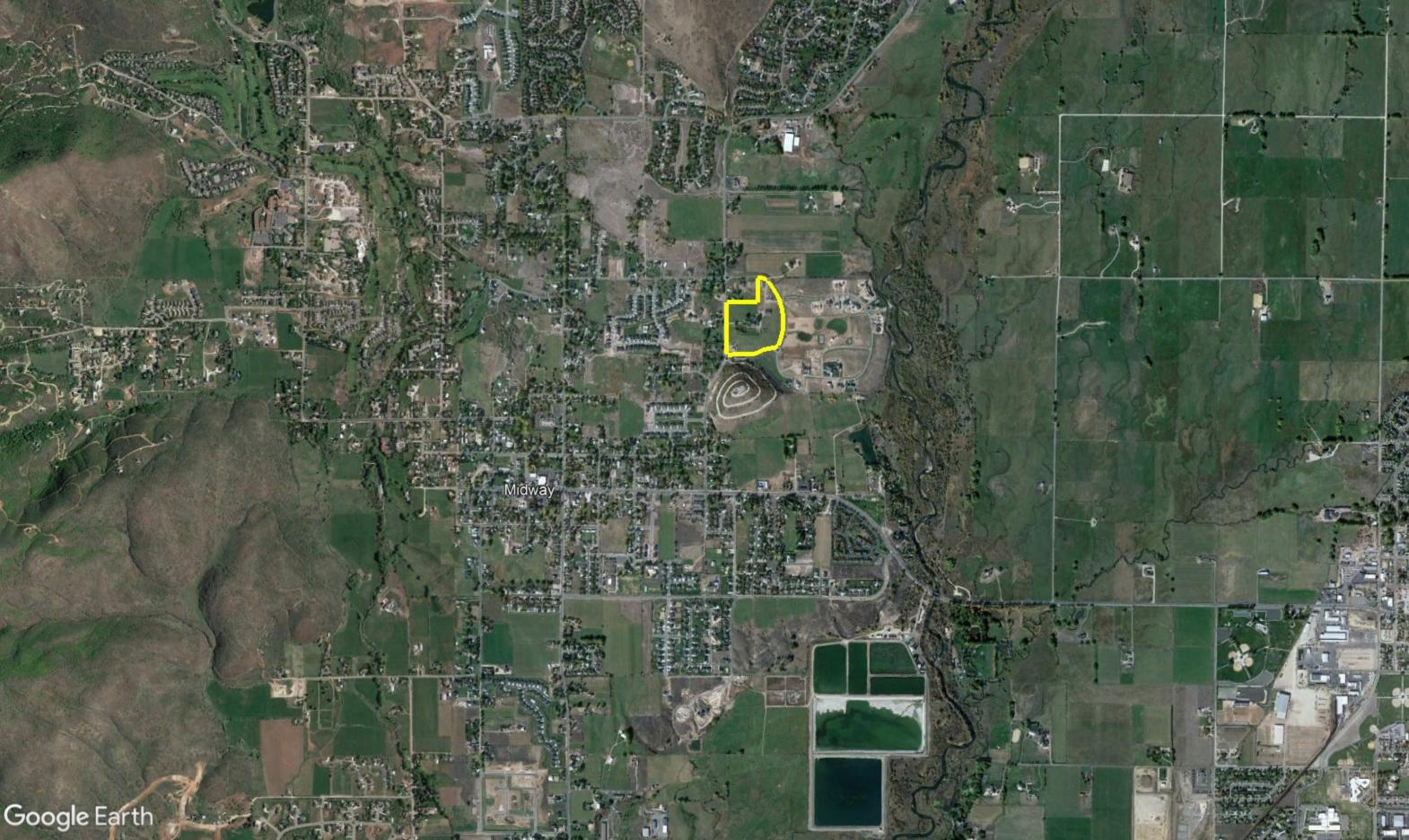
#### **ALTERNATIVE ACTIONS:**

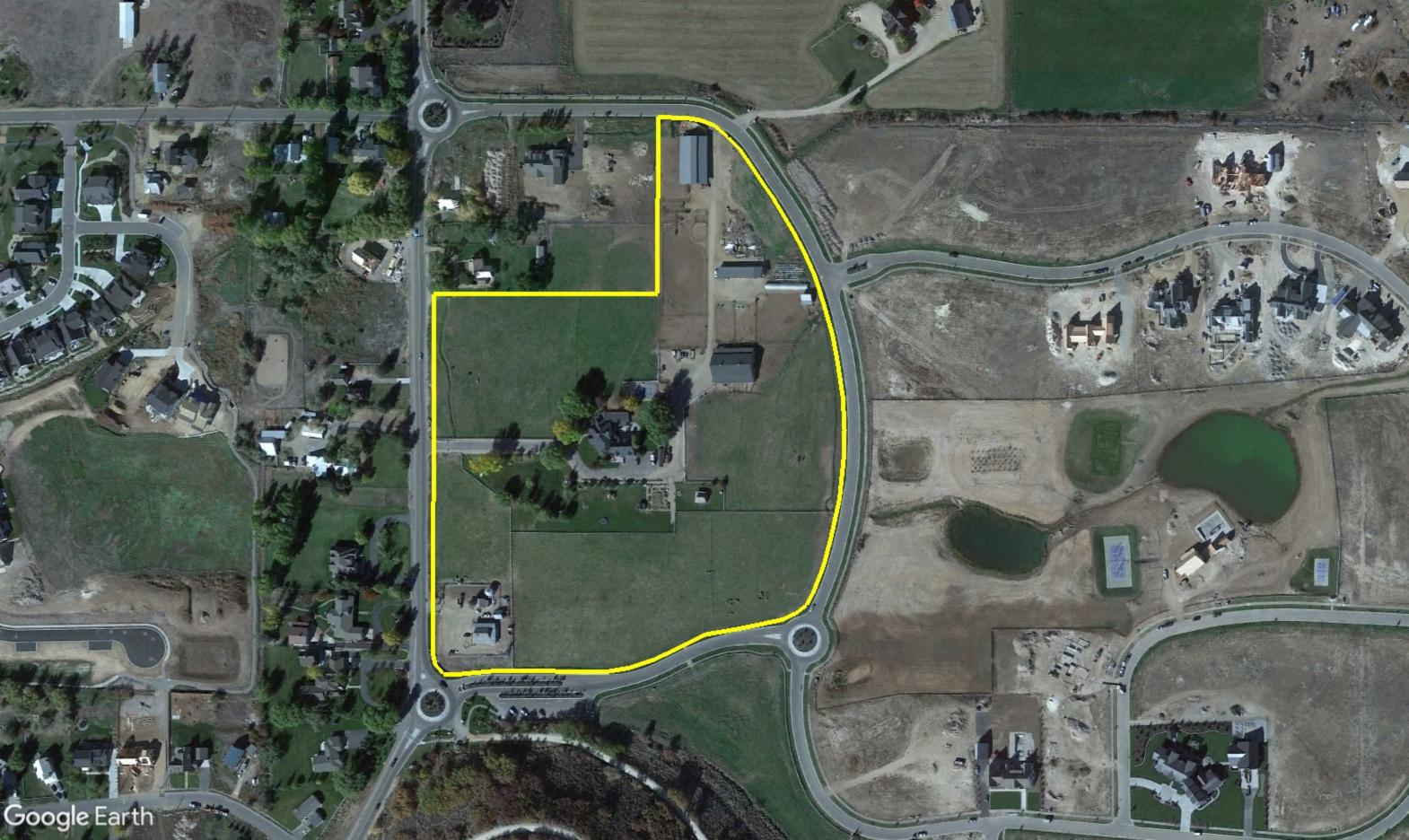
- 1. <u>Approval (conditional)</u>. This action can be taken if the City Council finds the proposal complies with code requirements.
  - a. Accept staff report
  - b. List accepted findings
  - c. Place condition(s) if needed

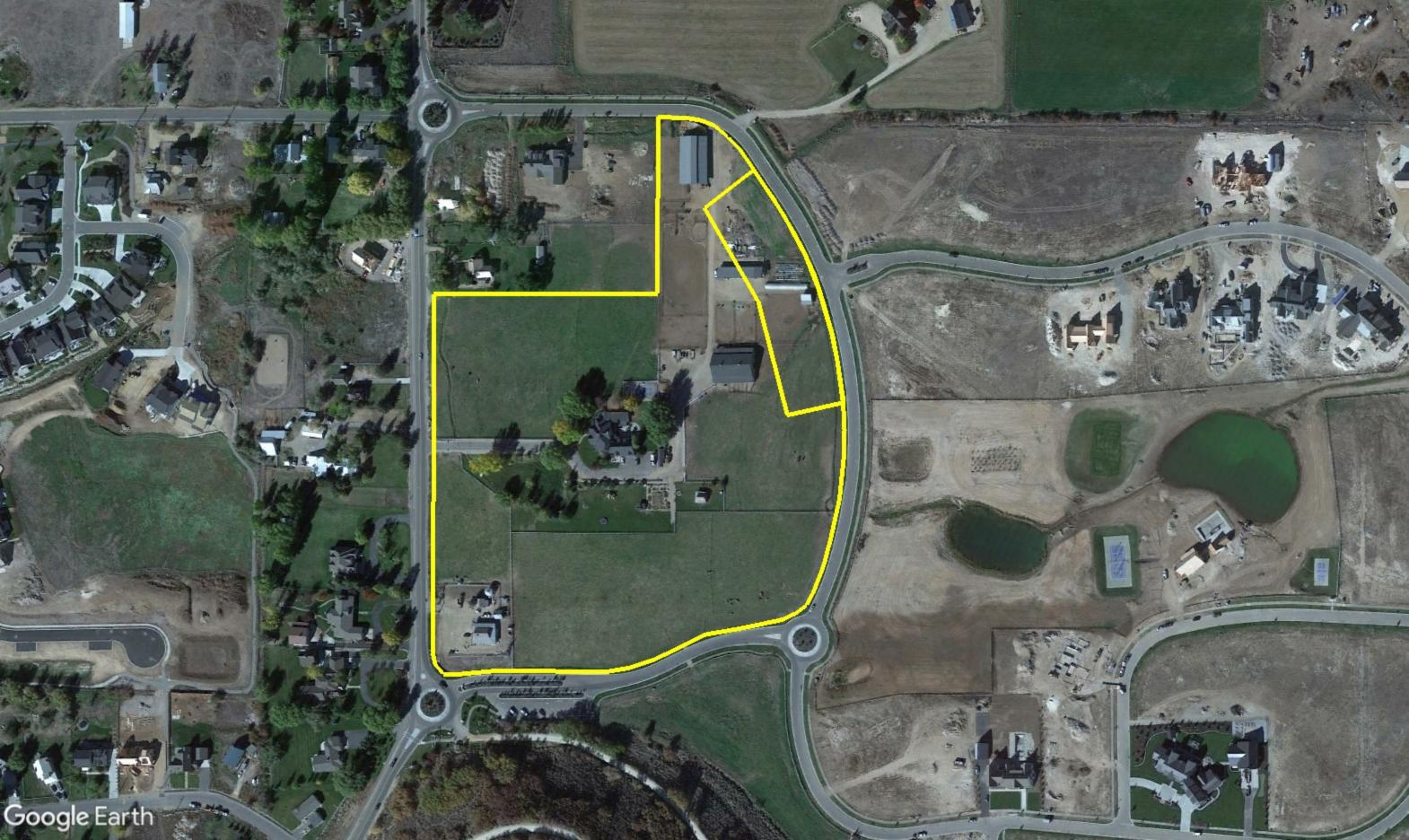
- 2. <u>Continuance</u>. This action can be taken if the City Council finds that there are unresolved issues.
  - a. Accept staff report
  - b. List accepted findings
  - c. Reasons for continuance
    - i. Unresolved issues that must be addressed
  - d. Date when the item will be heard again
- 3. <u>Denial</u>. This action can be taken if the City Council finds that the request does not comply with code requirements.
  - a. Accept staff report
  - b. List accepted findings
  - c. Reasons for denial

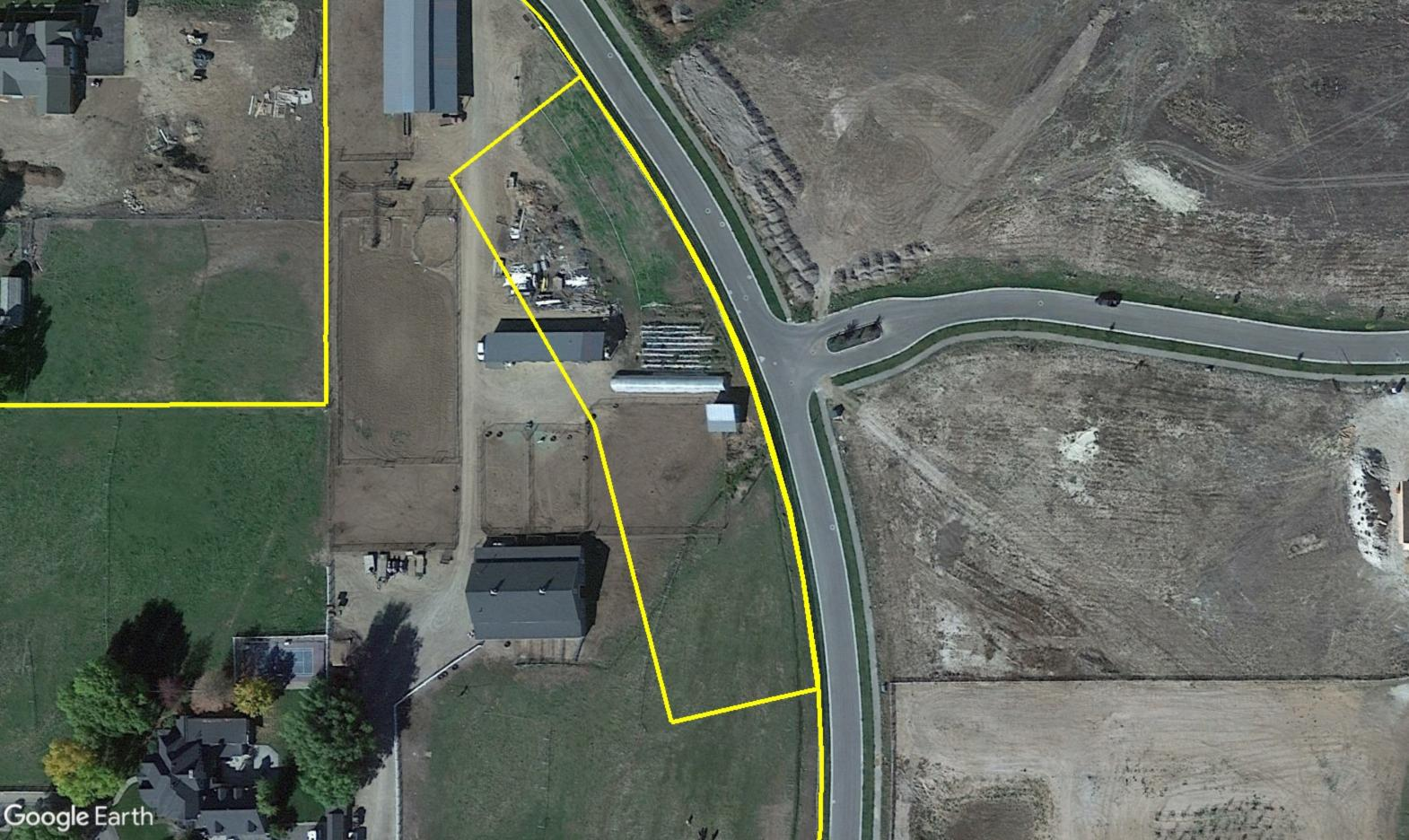
#### **PROPOSED CONDITIONS:**

• None









#### **Midway City Corporation**

Mayor: Celeste T. Johnson
City Council Members
Lisa Orme • Jeffery Drury
J.C. Simonsen • Steve Dougherty
Kevin Payne



75 North 100 West P.O. Box 277 Midway, Utah 84049 Phone: 435-654-3223

Fax: 435-654-4120 midwaycityut.org

September 12, 2023

Midway City Attn: Michael Henke 75 North 100 West Midway, Utah 84049 (Sent via e-mail)

Subject: White Acres PUD Development, Final Review

Dear Michael:

The Midway Engineering department recently reviewed the above development plans for Final Approval. The proposed development is located near 500 North and Whitaker Farm Way. The entire development contains 1.96 acres and contains 6 building pads. The following comments should be addressed with Final approval.

Water

The proposed development will be served from the Gerber Mahogany Springs zone and connect to the existing 8" water line within Whitaker Farm Way.

Irrigation

• The common area will be served by pressurized irrigation.

Roads

- The road should be re-paved within the limits of the asphalt cuts.
- Each building pad will front the existing Whitaker Farm Way, which is a public road.

Trails

• There's currently a trail within the Whitaker Farm development. No trails are proposed within this development.

Storm Drain

• The existing shoulder, swell and storm drain system will contain the storm drain.

Sincerely,

Wesley Johnson, P.E.

Midway City Engineer

cc: Berg Engineering (sent via email)

Our vision for the City of Midway is to be a place where citizens, businesses and civic leaders are partners in building a city that is family-oriented, aesthetically pleasing, safe, walkable and visitor friendly. A community that proudly enhances its small-town Swiss character and natural environment, as well as remaining fiscally responsible.

#### **Midway City Corporation**

Mayor: Celeste T. Johnson
City Council Members
Lisa Christen • Jeffery Drury
J.C. Simonsen • Steve Dougherty
Kevin Payne



75 North 100 West P.O. Box 277 Midway, Utah 84049 Phone: 435-654-3223 Fax: 435-654-4120

midwaycityut.org

#### White Acres PUD Final Approval

September, 5 2023

Michael Henke Midway City Planning Director,

I have reviewed the final plans for White Acres PUD for compliance with the 2018 International Fire Code (2018 IFC). The proposed plan meets the fire code requirements in the 2018 IFC including Appendix D for fire apparatus access. I have no fire code concerns with these final plans that have already been approved by the Midway City Planning Commission and are now awaiting approval from the Midway City Council.

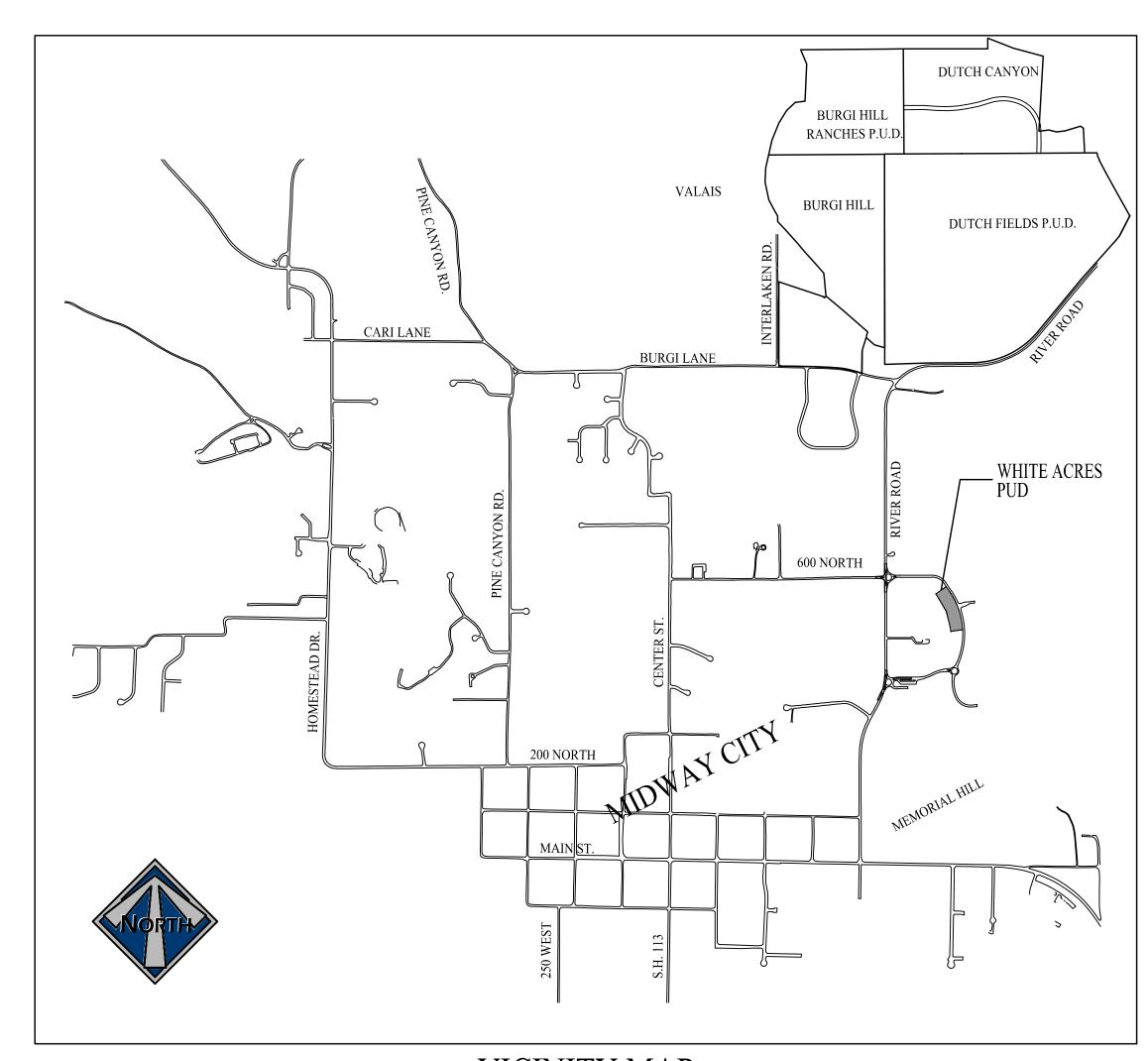
Tex R. Couch CBO/MCP Midway City Building Official/Fire Marshal 75 West 100 North

Midway, Utah 84049

tcouch@midwaycityut.org (435)654-3223 Ext. 107

# WHITE ACRES PUD

# FINAL APPLICATION



VICINITY MAP

# SHEET INDEX

- **EXISTING CONDITIONS PLAN**
- SITE PLAN
- 3. PLAT
- LANDSCAPE PLAN
- UTILITY PLAN
- WATER AND PI CONSTRUCTION DETAILS
- SEWER PLAN AND PROFILE
- SEWER CONSTRUCTION DETAILS
- 9. STORM WATER POLLUTION PREVENTION PLAN

MIDWAY MEADOWS RANCH LLC WHITE ACRES PUD

COVER

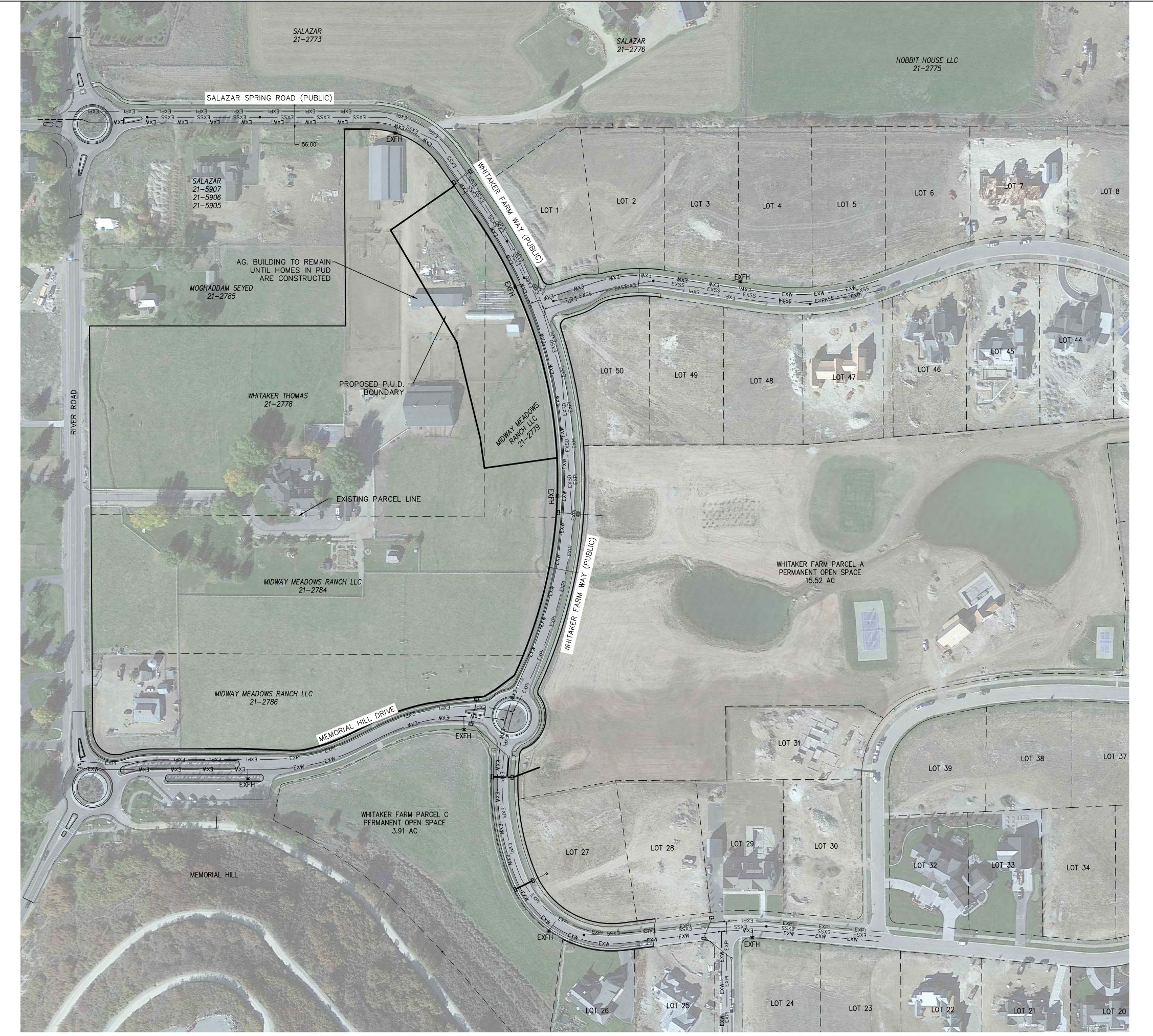
BERG ENGINEERING
380 E Main St. Suite 204
Midway, Ut 84049
ph 435.657.9749

THIS DOCUMENT IS INCOMPLETE AND IS RELEASED TEMPORARILY FOR INTERIM REVIEW ONLY. IT IS NOT INTERIDED FOR CONSTRUCTION,

BIDDING, OR PERMIT PURPOSES. PAUL D. BERG P.E.

SERIAL NO. 295595 DATE: <u>3 AUG 2023</u>

DESIGN BY: PDB DATE: 3 AUG 2023 DRAWN BY: JNE REV:



<u>LEGEND</u>

— EXSS — EXISTING SEWER

—EXW — EXISTING WATER

— EXPI — EXISTING PRESSURIZED IRRIGATION

— EXSD — EXISTING STORM DRAIN

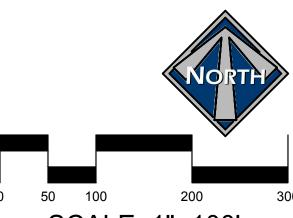
EXFH EXISTING FIRE HYDRANT

BLUE STAKE NOTE:

LOCATION OF EXISTING UTILITIES SHOWN ON PLAN ARE APPROXIMATE AND MAY BE INCOMPLETE. CONTRACTOR IS RESPONSIBLE FOR BLUE STAKING OF UTILITIES.

THIS DOCUMENT IS INCOMPLETE AND IS RELEASED TEMPORARILY FOR INTERIM REVIEW ONLY. IT IS NOT INTENDED FOR CONSTRUCTION, BIDDING, OR PERMIT PURPOSES.

PAUL D. BERG P.E. SERIAL NO. <u>295595</u> DATE: <u>3 AUG 2023</u>



SCALE: 1"=100' Scale 1" = 200' for 11x17

MIDWAY MEADOWS RANCH LLC WHITE ACRES PUD

EXISTING CONDITIONS PLAN



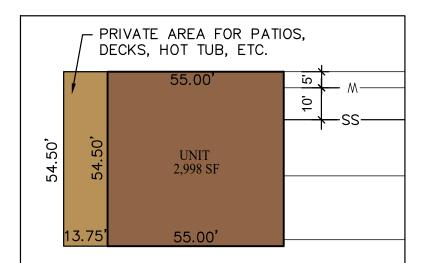
DESIGN BY: PDB DATE: 3 AUG 2023 DRAWN BY: JNE REV:

#### SETBACK NOTES:

1. ALL UNITS HAVE A 40'-50' FRONT SETBACK. 2. THE MINIMUM SETBACK FOR THIS PUD MAY BE LESS THAN 100' FROM THE PERIPHERAL

PER THE ANNEXATION AGREEMENT AND MEETS THE REQUIREMENTS OF THE ANNEXATION AGREEMENT. THE REAR SETBACK IS NOT COUNTED AS OPEN SPACE PER 16.16.110.C. MINIMUM REAR SETBACK IS 30 FEET.

PROPERTY LINE SINCE THIS IS A LEGAL PUD



SCALE: 1"=30' MIDWAY CITY PUD CODE ALLOWS 3,000 SF PADS.



LAND USE CALCS:

WHITAKER FARM:

TOTAL WHITAKER PROPERTIES: TOTAL PUD AREA: REMAINING WHITAKER PARCEL: PUD UNITS

6 UNITS OPEN SPACE PARCEL C PREVIOUSLY DEDICATED WITH

19.87 ACRES

1.83 ACRES

3.91 ACRES (199%)

18.37 ACRES

DENSITY NOTE

12 PUD UNITS ARE ALLOWED PER SECTION OF THE ANNEXATION AGREEMENT WITHIN MIDWAY CITY. SEE ENTRY 446998 FOR ADDITIONAL DETAILS.

#### <u>LEGEND</u>

GRASS AREA (1.15 ACRES)



PUBLIC TRAIL



MULCH (0.13 ACRES)



UNIT (0.41 ACRES)



PRIVATE AREA FOR PATIOS, DECK, HOT TUB, PERGOLA, ETC. (0.10 ACRES)

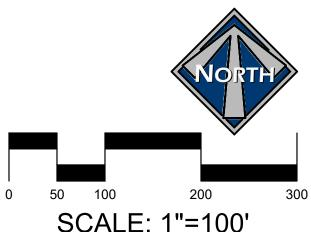
## OPEN SPACE NOTE:

1. PARCELS A AND B COMBINED ARE 16.02 ACRES AND PROVIDE 19.8% OPEN SPACE FOR WHITAKER FARM.

- 2. PARCEL C IN THE WHITAKER FARM DEVELOPMENT IS OWNED BY MIDWAY MEADOWS RANCH LLC.
- 3. PARCEL C IS OPEN SPACE THAT HAS ALREADY BEEN DEDICATED THAT MAY BE USED FOR THE PUD.

THIS DOCUMENT IS INCOMPLETE AND IS RELEASED TEMPORARILY FOR INTERIM REVIEW ONLY. IT IS NOT INTENDED FOR CONSTRUCTION, BIDDING, OR PERMIT PURPOSES.

PAUL D. BERG P.E. SERIAL NO. <u>295595</u> DATE: 3 AUG 2023



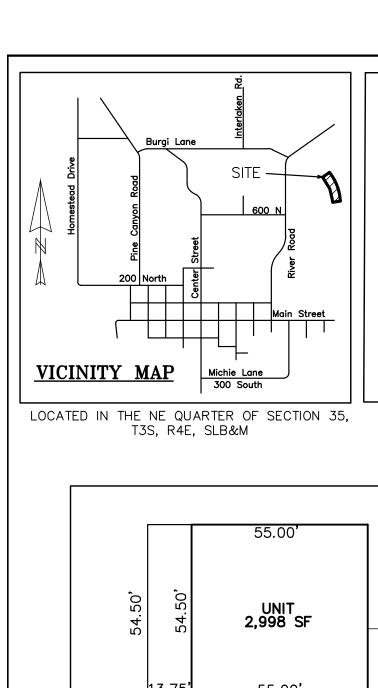
SCALE: 1"=100' Scale 1" = 200' for 11x17

MIDWAY MEADOWS RANCH LLC WHITE ACRES PUD

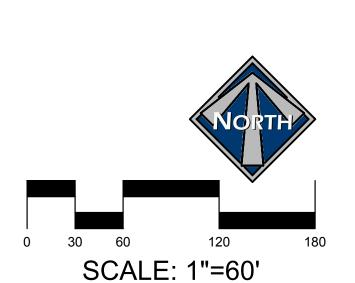
FINAL SITE PLAN



DESIGN BY: PDB DATE: 3 AUG 2023 DRAWN BY: JNE REV:



# PHASE MIDWAY MEADOWS RANCH LLC WHITE ACRES PHASING



# **LEGEND** COMMON AREA (1.24 AC) PRIVATE AREA #1 (HOUSE PAD) (0.41 AC) PRIVATE AREA #2 (PATIO) (0.10 AC) LIMITED COMMON AREA (DRIVEWAY) (0.13 AC)20' PUBLIC TRAIL AND

UTILITY EASEMENT

WHITE ACRES PUD PHASE 1

# BOUNDARY DESCRIPTION

BEGINNING AT A POINT WHICH IS SOUTH 220.24 FEET AND EAST 682.66 FEET FROM THE FOUND WASATCH COUNTY SURVEYORS MONUMENT FOR THE NORTHWEST CORNER OF THE NORTHEAST QUARTER CORNER SECTION OF SECTION 35, TOWNSHIP 3 SOUTH, RANGE 4 EAST, SALT LAKE BASE AND MERIDIAN:

THENCE NORTH 55°11'40" EAST 137.58 FEET; THENCE SOUTH 34°48'20" EAST 38.55 FEET; THENCE SOUTH ALONG THE ARC OF A 944.00 FOOT RADIUS CURVE TO THE RIGHT 512.34 FEET (CENTRAL ANGLE OF 31°05'46" AND A CHORD BEARING NORTH 19°17'26" WEST 506.07 FEET); THENCE WEST 152.12 FEET; THENCE NORTH 07°54'3" WEST 23.59 FEET; THENCE NORTH 13°41'34" WEST 200.99 FEET; THENCE NORTH 30°33'07" WEST 194.41 FEET; THENCE NORTH 00°31'10" WEST 44.71 FEET TO THE POINT OF BEGINNING.

CONTAINING: 1.83 ACRES

### BASIS OF BEARING

BASIS OF BEARING IS NORTH 00°06'57" WEST 5322.62 FEET (MEASURED) BETWEEN THE NORTHWEST CORNER THE NORTHEAST QUARTER CORNER SECTION OF SECTION 35, TOWNSHIP 3 SOUTH, RANGE 4 EAST, SALT LAKE BASE AND MERIDIAN AND THE NORTHWEST CORNER OF THE NORTHEAST QUARTER CORNER SECTION OF SECTION 26, TOWNSHIP 3 SOUTH, RANGE 4 EAST, SALT LAKE BASE AND MERIDIAN.

# SURVEYOR'S CERTIFICATE

IN ACCORDANCE WITH SECTION 10-9a-603 OF THE UTAH CODE, I, KEVIN BALLS, DO HEREBY CERTIFY THAT I AM A PROFESSIONAL LAND SURVEYOR HOLDING LICENSE NUMBER 11207308 IN ACCORDANCE WITH TITLE 58, CHAPTER 22, OF THE PROFESSIONAL ENGINEERS AND PROFESSIONAL LAND SURVEYORS LICENSING ACT.

I FURTHER CERTIFY THAT I HAVE COMPLETED A SURVEY OF THE PROPERTY DESCRIBED ON THE PLAT IN ACCORDANCE WITH SECTION 17-23-17 OF THE UTAH CODE, AND HAVE VERIFIED ALL MEASUREMENTS, AND HAVE PLACED MONUMENTS AS REPRESENTED ON THE PLAT.

> DATE SURVEYOR (SEE SEAL BELOW)

# 55.00' TYPICAL UNIT DETAIL SCALE: 1"=30'

<b>BUILDING</b>	PAD	COORDINATES

POINT	NORTHING	EASTING
A	9804.71	10771.09
B	9758.77	10800.40
C	9739.07	10811.36
D	9691.65	10838.22
E	9671.13	10854.15
F	9621.03	10875.60
G	9598.95	10889.95
H	9547.10	10906.71
I	9519.67	10905.01
J	9466.45	10916.73
K	9442.57	10921.57
K	9442.57	10921.57
L	9388.60	10929.11

### ADDRESS TABLE

1	XXX WHITAKER FARM WAY
2	XXX WHITAKER FARM WAY
3	XXX WHITAKER FARM WAY
4	XXX WHITAKER FARM WAY
5	XXX WHITAKER FARM WAY
6	XXX WHITAKER FARM WAY

#### RIGHT TO FARM NOTICE:

PURCHASERS OF LOTS IN THIS DEVELOPMENT ARE HEREBY NOTIFIED THAT THEY ARE PURCHASING PROPERTY ADJACENT TO OR NEARBY FARMLAND AND AGREE TO PROTECT THE RIGHT TO FARM OF THESE PROPERTY OWNERS. PURCHASERS ARE ADVISED THAT FARM HOURS RUN LATE AND BEGIN EARLY AND THAT FARM OPERATIONS AND ANIMALS CREATE NOISE AND ODORS WHICH MAY BE OBJECTIONABLE TO SOME PURCHASERS. EVEN THOUGH FARMERS MAY NOT DIRECTLY WATER YOUR PROPERTIES, YOU MAY EXPERIENCE GROUND WATER SEEPAGES AND/OR SPRINKLER OVERSPRAY FROM THEIR IRRIGATION. DUMPING GRASS CLIPPINGS OR ANY OTHER MATERIALS ONTO THE PROPERTY OF ANOTHER WITHOUT PERMISSION IS AN ILLEGAL TRESPASS.

COMMON AREA IS A PUBLIC UTILITY EASEMENT ALL COMMON AREA IS DEDICATED AS A PUBLIC UTILITY EASEMENT.

	SALAZAR 21–2773  23  26	BASIS OF BEARING NO0°06'57"W 5,322.62' MONUMENT TO MONUMENT	SALAZAR 21–2776
	SALAZAR SPRING ROAD (PUBLIC)		
	FOUND WASATCH COUNTY BRASS CAP FOR THE NORTHWEST CORNER OF THE NORTHEAST QUARTER CORNER OF SECTION 35, TOWNSHIP 3 SOUTH, RANGE 4 EAST, SALT LAKE BASE AND MERIDIAN	EAST 682.66'	
	SALAZAR SPRING SUBDIVISION	BARN LOSS 250.25	
LOT 3	LOT 2	N34°48'2 38.55'	CO"W  WHITAKER FARM LOT 2  LOT 1
	MOGHADDAM SEYED 21–2785	POB NO0'31'10"W 44.71'  THOMAS WHITAKER TRUST	WATERS EDGE ROAD (PUBLIC)
	CURVE TABLE	THOMAS WILLARER TROST	WHITAKER FARM LOT 50
	CURVE RADIUS LENGTH DELTA BEARING CHORD  C1 944.00' 512.34' 31°05'46" N19°17'26"W 506.07'	EXISTING BARN  EXISTING	DATE:  MIDWAY SANITATION DISTRICT
			L
		N07°54'23"W 23.59' N90°00'00	O"W 152.12'  MIDWAY IRRIGATION COMPANY

#### RESERVATION OF COMMON AREA

THE OWNER, HAS DESIGNATED HEREIN CERTAIN COMMON AREAS AND LIMITED COMMON AREAS INTENDED FOR THE USE BY THE OWNERS, THEIR GUESTS, AND INVITEES, AND ARE HEREBY RESERVED FOR THEIR COMMON USE AND ENJOYMENT AS PROVIDED IN THE DECLARATION OF COVENANTS AND RESTRICTIONS OF THE WHITE ACRES P.U.D. AND AS ENFORCED BY THE HOME OWNERS ASSOCIATION.

# OWNER'S DEDICATION

KNOW ALL MEN BY THESE PRESENTS THAT, THE UNDERSIGNED OWNER(S) OF THE PROPERTY DESCRIBED HEREON, HAVE CAUSED THE SAME TO BE SUBDIVIDED INTO PADS, DRIVEWAYS, EASEMENTS, LIMITED COMMON, AND COMMON AREA AND IN ACCORDANCE WITH THE TERMS AND CONDITIONS OF THE DECLARATION HEREBY DEDICATE THOSE AREAS LABELED AS EASEMENTS, LIMITED COMMON, AND COMMON AREA, FOR THE CONSTRUCTION AND MAINTENANCE OF PUBLIC UTILITIES AND EMERGENCY VEHICLE ACCESS.

ATED	) THIS	_DAY_OF	,	A.D. 20
Y:				
	MIDWAY MEADOWS RANC	H LLC		

### ACKNOWLEDGMENT

STATE OF UTAH $\rightarrow$ S.S.	
	, A.D. 20 PERSONALLY APPEARED ,, WHO DULY ACKNOWLEDGED
TO ME THAT HE/SHE DID EXECUTE	,, WHO DULY ACKNOWLEDGED THE SAME IN THE CAPACITY INDICATED.

MY COMMISSION EXPIRES \_\_\_\_\_\_ \_\_\_

THE CITY COUNCIL OF MIDWAY CITY, WASATCH COUNTY, STATE OF UTAH, HEREBY APPROVES THIS PLANNED UNIT DEVELOPMENT AND ACCEPTS THE DEDICATION OF EASEMENTS AND PUBLIC RIGHTS-OF-WAY HEREON SHOWN.

ACCEPTANCE BY MIDWAY CITY

NOTARY PUBLIC

(SEE SEAL BELOW)

THIS	DAY OF		, A.D. 20
APPROVED		ATTEST	
	MAYOR		CLERK—RECORDER (SEE SEAL BELOW)
APPROVED		ATTEST	
	CITY ATTORNEY		CITY ENGINEER

# PLANNING COMMISSION APPROVAL

APPROVED THIS		DAY OF		. A.D. 20_	BY THE
	MIDWAY		CITY	•	COMMISSION

PLANNING DIRECTOR CHAIRMAN, PLANNING COMMISSION

# WHITE ACRES PUD PHASE 1

A PLANNED UNIT DEVELOPMENT, MIDWAY CITY, WASATCH COUNTY, STATE OF UTAH SCALE: 1" = 60 FEET

## COUNTY SURVEYOR'S CERTIFICATE

APPROVED	AS TO	FORM	ON THIS	ROS#
DAY OF		,	20 .	" ———

NOTARY PUBLIC SEAL

SURVEYOR'S SEAL

COUNTY RECORDER

COUNTY SURVEYOR

CLERK-RECORDER SEAL

CITY ENGINEER SEAL


l		
١		
l		
l		
l		
l		
l		
l		
l		
l		
١		
١		

<u>SURVEYOR</u> KEVIN BALLS, PLS SUMMIT ENGINERERING 35 WEST CENTER HEBER CITY, UT 84032 PHONE (435) 654-9229 DATE OF SURVEY: APRIL 2018



#### LANDSCAPE REQUIREMENTS:

- 70% OF AREA WITHIN FRONT AND SIDE YARD TO BE LANDSCAPED (70% PROVIDED).
  1 TREE PER 2,904 SF (GROSS) OF COMMON AREA/OPEN SPACE (18 TREES).
  STREET TREES PLANTED 40' ON CENTER (2" CAL.).



2"Cal

2"Cal

2"Cal

2"Cal

2"Cal

# PLANT SCHEDULE WHITAKER PUD

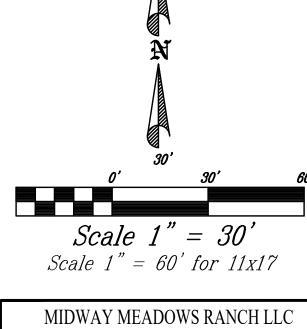
TREES	QTY	COMMON / BOTANICAL NAME	CONT
	4	Autumn Blaze Maple / Acer freemanii `Autumn Blaze`	B & B
	4	Common Hackberry / Celtis occidentalis	B&B
	14	Thornless Hawthorn / Crataegus crus-galli `Inermis`	B&B
	3	Autumn Purple Ash / Fraxinus americana `Autumn Purple`	B & B
The state of the s	4	Canada Red Chokecherry / Prunus virginiana `Canada Red`	B & B
EVERGREEN TRE	EES QTY	COMMON / BOTANICAL NAME	CONT
	3	Colorado Spruce / Picea pungens	B&B
SHRUBS	<u>QTY</u>	COMMON / BOTANICAL NAME	CONT
	36	Tatarian Dogwood / Cornus alba `lvory Halo` TM	5 gal
	36	Northern Gold Forsythia / Forsythia x `Northern Gold`	5 gal
	36	Incrediball White Hydrangea / Hydrangea arborescens `Incrediball`	5 gal
	36	Black Lace Elderberry / Sambucus nigra `Black Lace`	5 gal
	18	Magic Carpet Spirea / Spiraea japonica `Magic Carpet`	5 gal
EVERGREEN SHI	RUBS QTY	COMMON / BOTANICAL NAME	CONT
	36	Dwarf Serbian Spruce / Picea omorika `Nana`	5 gal
GRASSES	QTY	COMMON / BOTANICAL NAME	CONT
	18	Feather Reed Grass / Calamagrostis x acutiflora `Karl Foerster`	1 gal
PERENNIALS	QTY	COMMON / BOTANICAL NAME	CONT
	18	Summer Pastels Yarrow / Achillea millefolium `Summer Pastels`	1 gal
GROUND COVER	<u>QTY</u>	COMMON / BOTANICAL NAME	CONT
	50,054 sf	Kentucky Bluegrass / Poa pratensis	sod
MULCH	QTY	COMMON / BOTANICAL NAME	CONT
Jole 1	5,566 sf	Wood Mulch / Wood Mulch	Mulch

THIS DOCUMENT IS RELEASED FOR REVIEW ONLY. IT IS NOT INTENDED FOR CONSTRUCTION UNLESS SIGNED AND SEALED. 

 CARL N. BERG
 PLA

 SERIAL NO. \_7162790

 DATE: \_3 AUG 2023

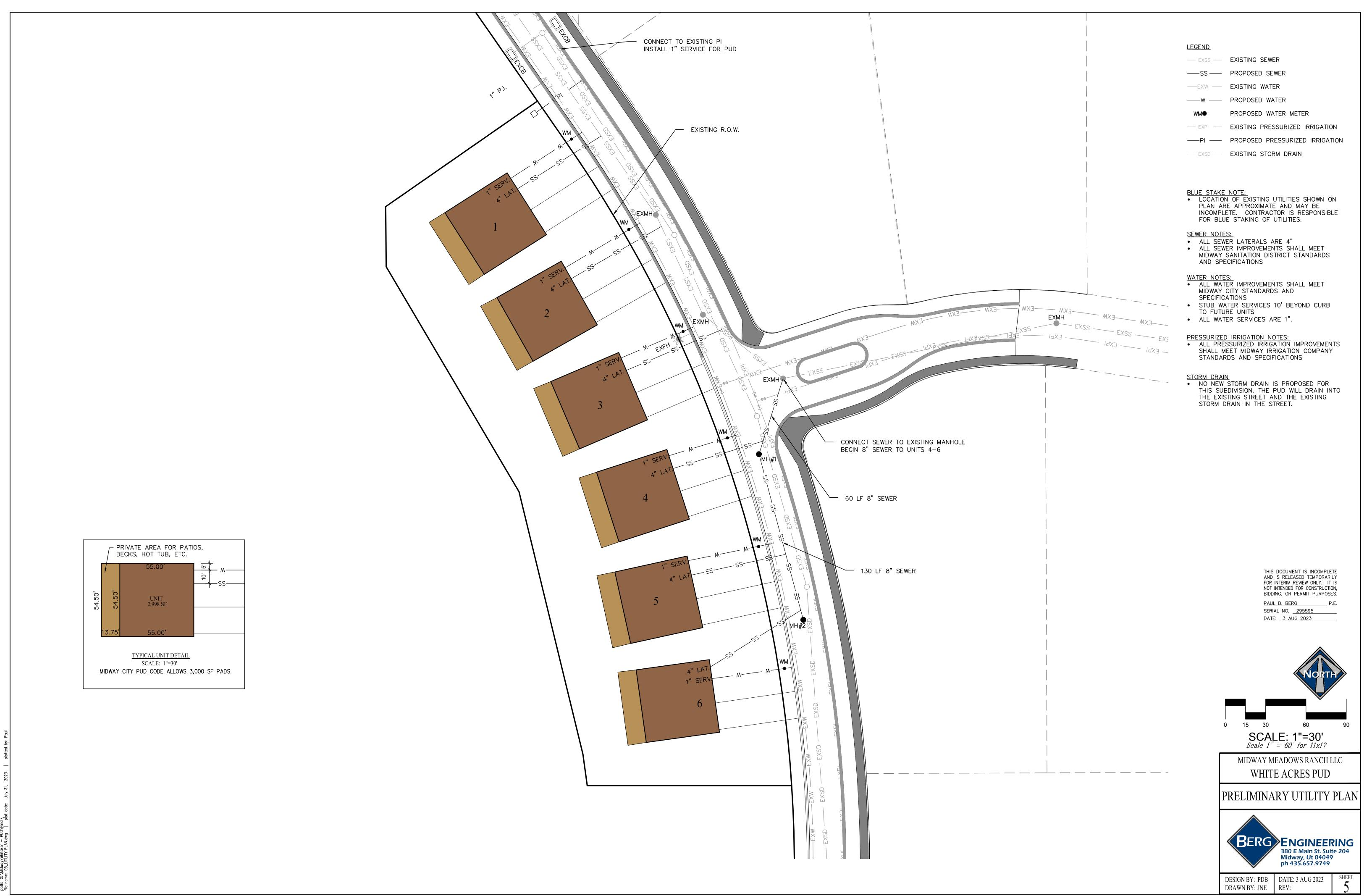


WHITE ACRES PUD

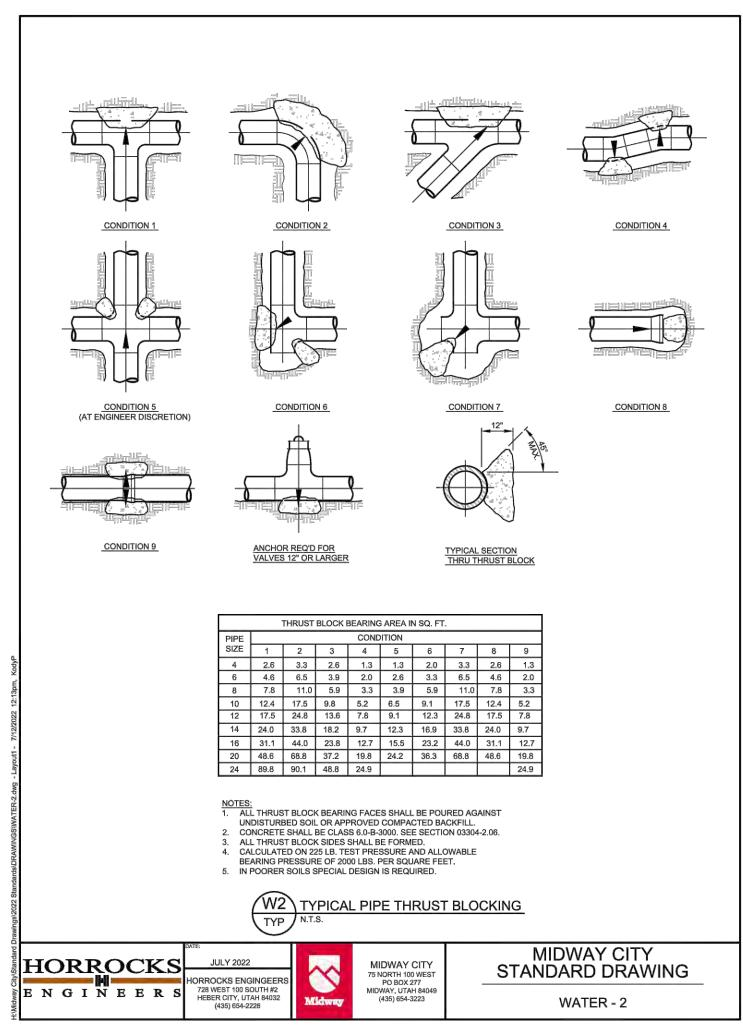
LANDSCAPE PLAN

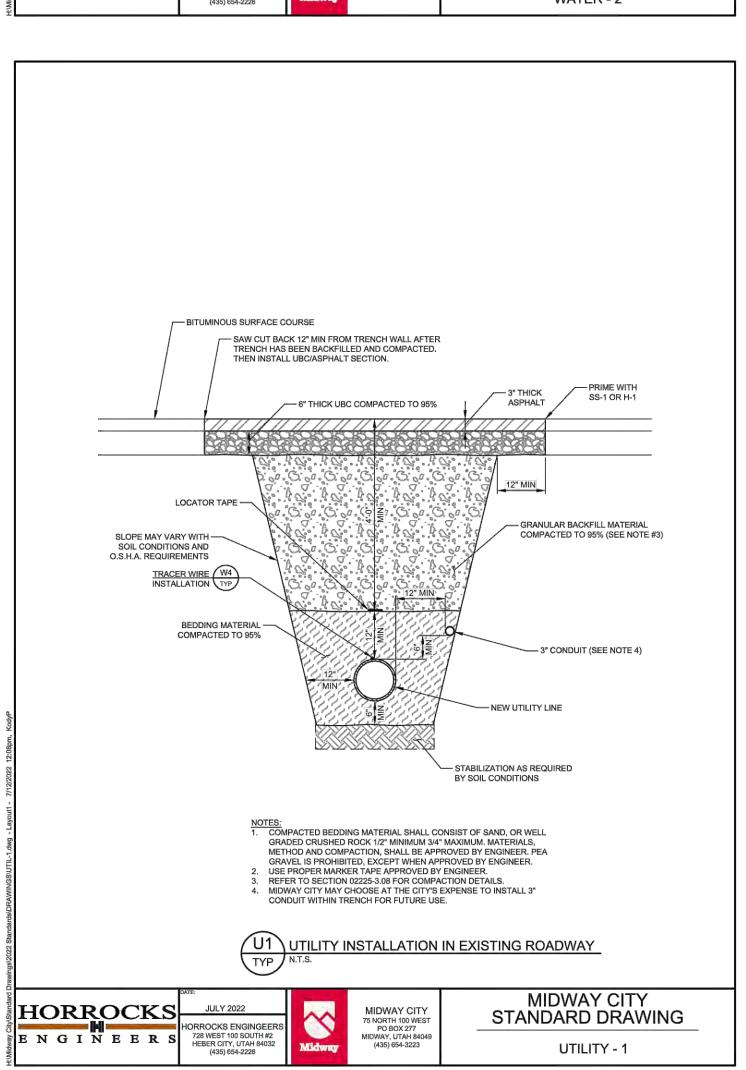


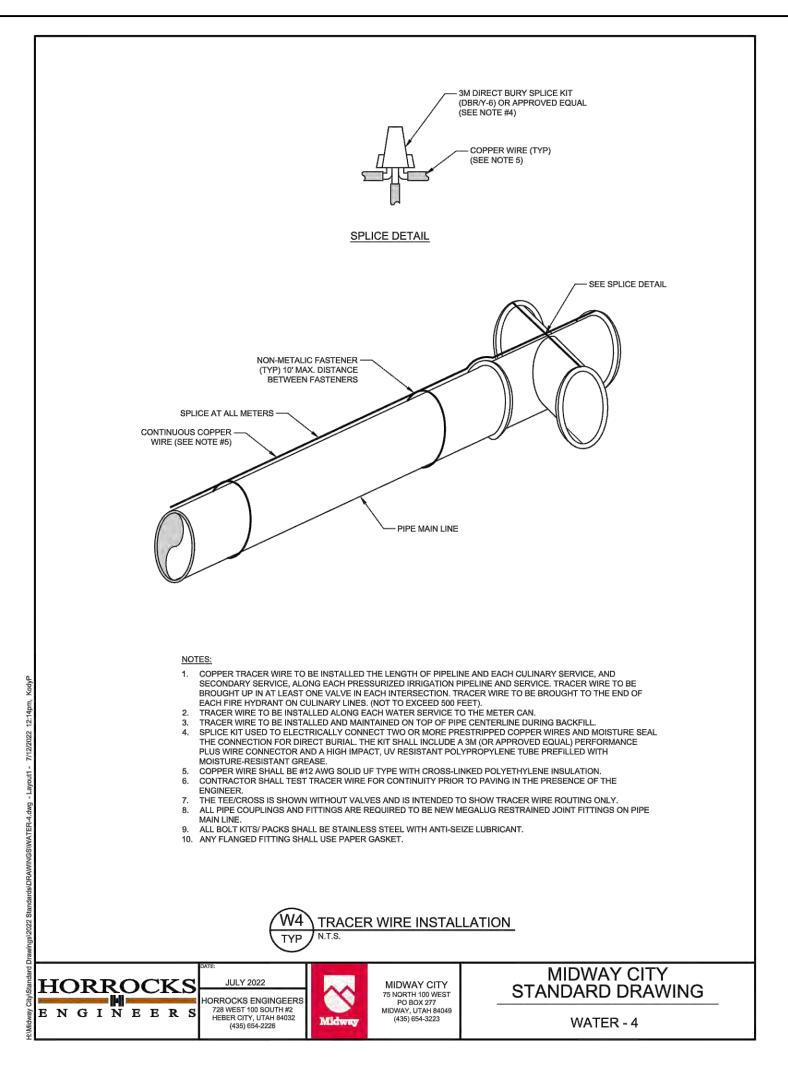
380 E Main St, Suite 204 Midway, Ut 84049 ph. (801) 723-2000

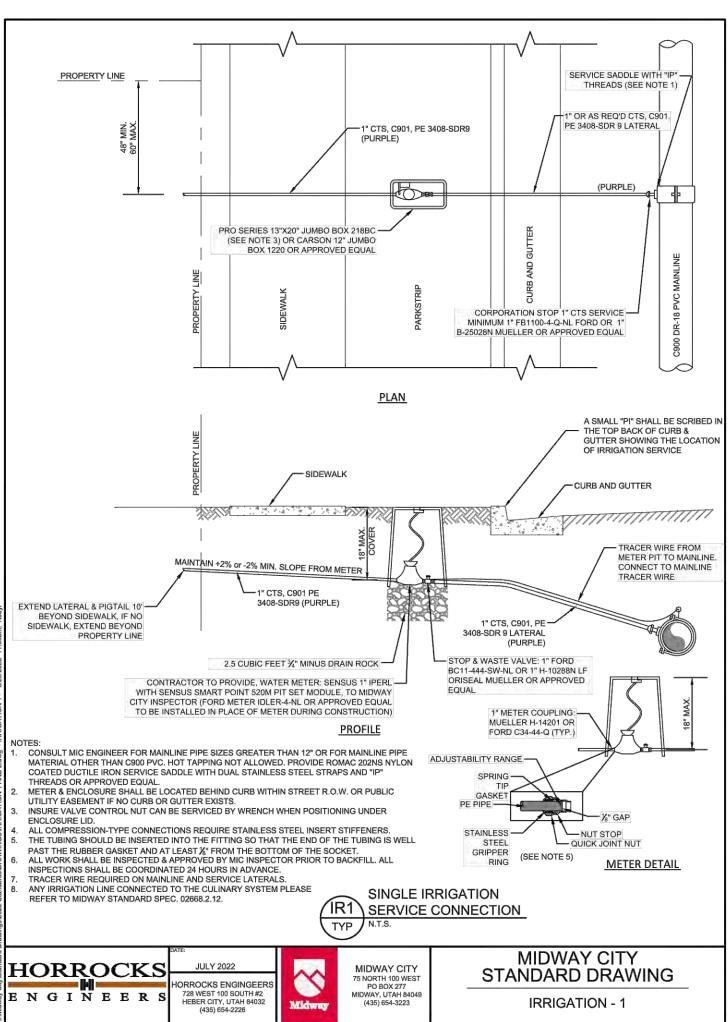


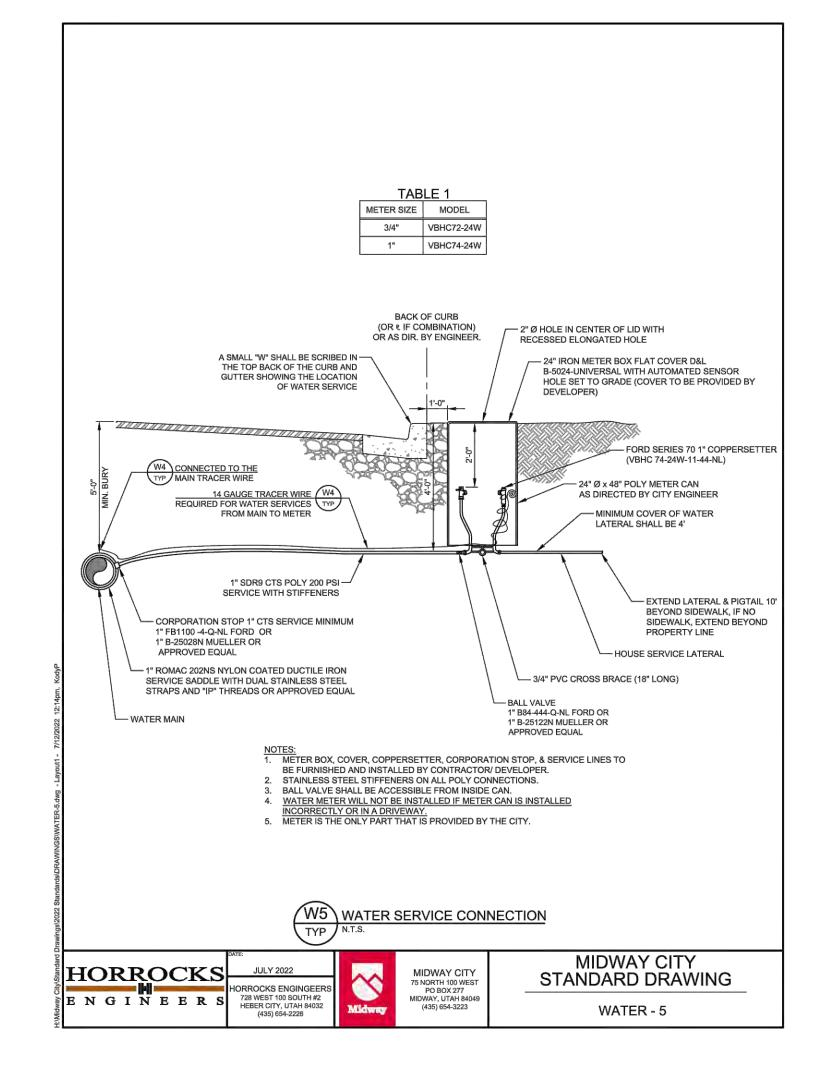
oth: X:\Midwov\Whiteker = PIII\Final\











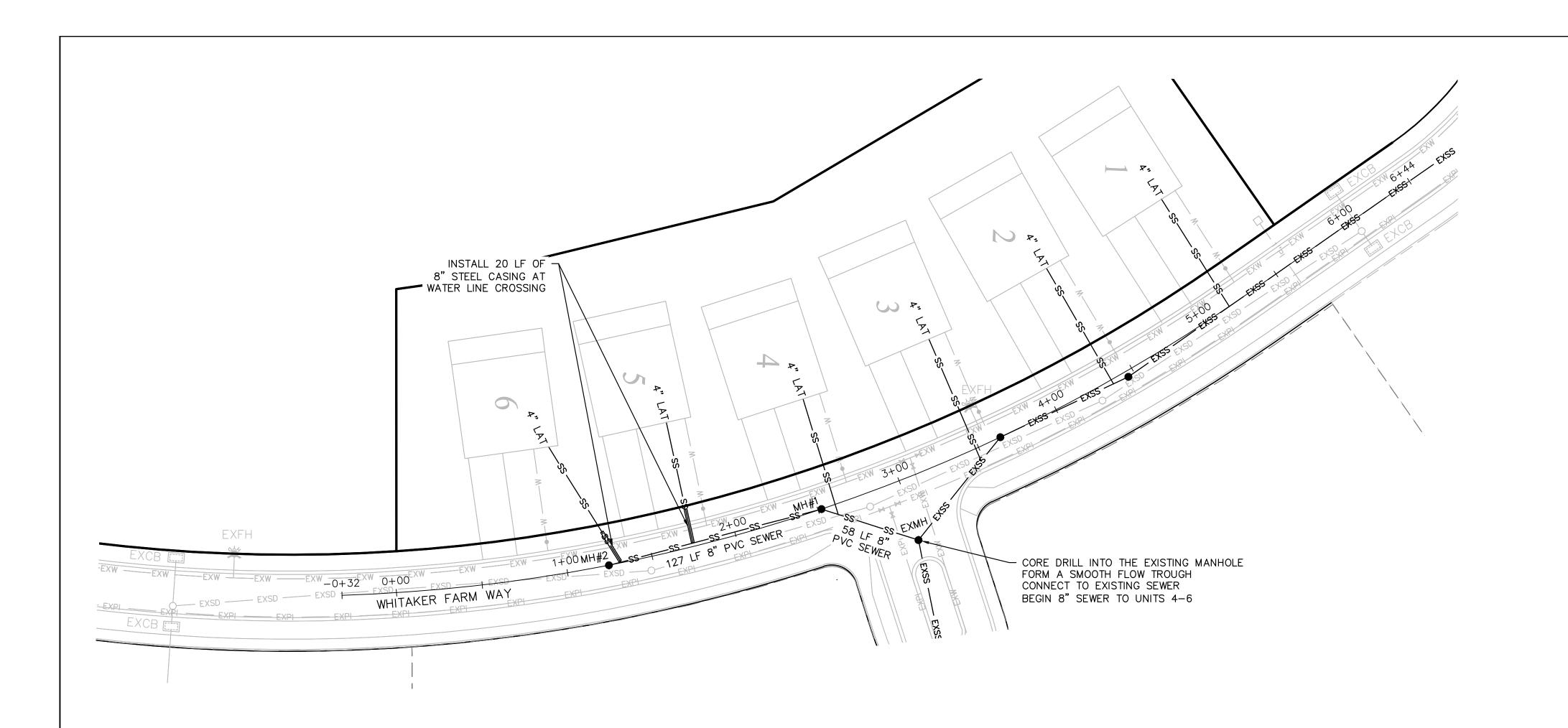
MIDWAY MEADOWS RANCH LLC
WHITE ACRES PUD

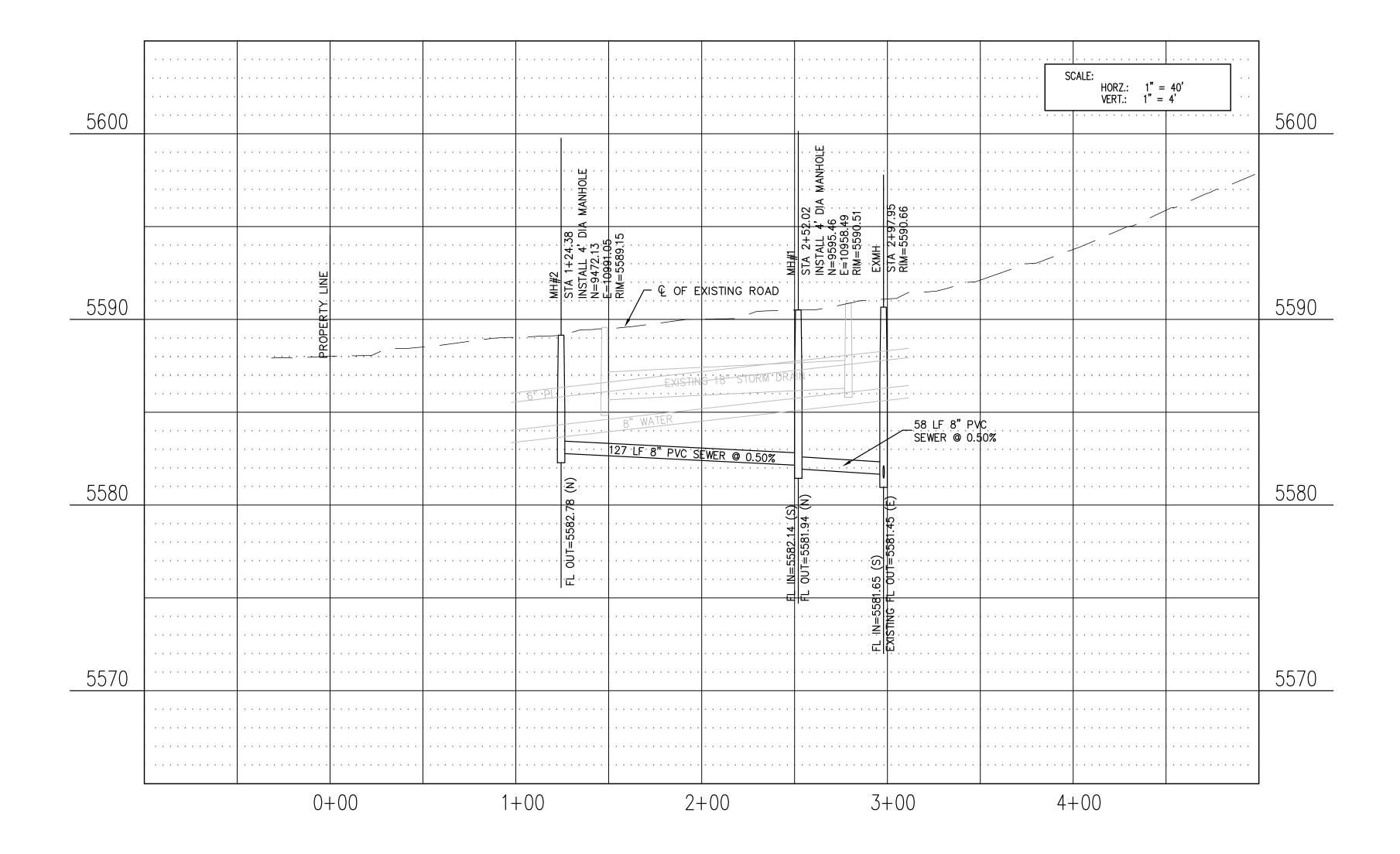
WATER & PI CONSTRUCTION DETAILS



DESIGN BY: PDB DATE: 3 AUG 2023 DRAWN BY: JNE REV:

SHEET 6





#### <u>LEGEND</u>

— EXSS — EXISTING SEWER ----ss ---- PROPOSED SEWER

---EXW --- EXISTING WATER PROPOSED WATER

PROPOSED WATER METER WM

FIRE HYDRANT

EXISTING PRESSURIZED IRRIGATION PROPOSED PRESSURIZED IRRIGATION

- EXSD - EXISTING STORM DRAIN

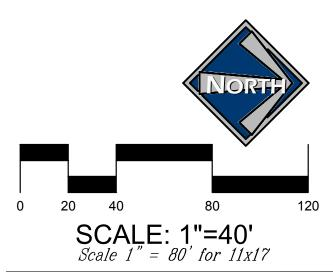
BLUE STAKE NOTE:

• LOCATION OF EXISTING UTILITIES SHOWN ON PLAN ARE APPROXIMATE AND MAY BE INCOMPLETE. CONTRACTOR IS RESPONSIBLE FOR BLUE STAKING OF UTILITIES.

 ALL SEWER CONSTRUCTION SHALL MEET MIDWAY SANITATION DISTRICT STANDARDS AND SPECIFICATIONS.

> THIS DOCUMENT IS INCOMPLETE AND IS RELEASED TEMPORARILY FOR INTERIM REVIEW ONLY. IT IS NOT INTENDED FOR CONSTRUCTION, BIDDING, OR PERMIT PURPOSES.

PAUL D. BERG SERIAL NO. <u>295595</u> DATE: <u>3 AUG 2023</u>



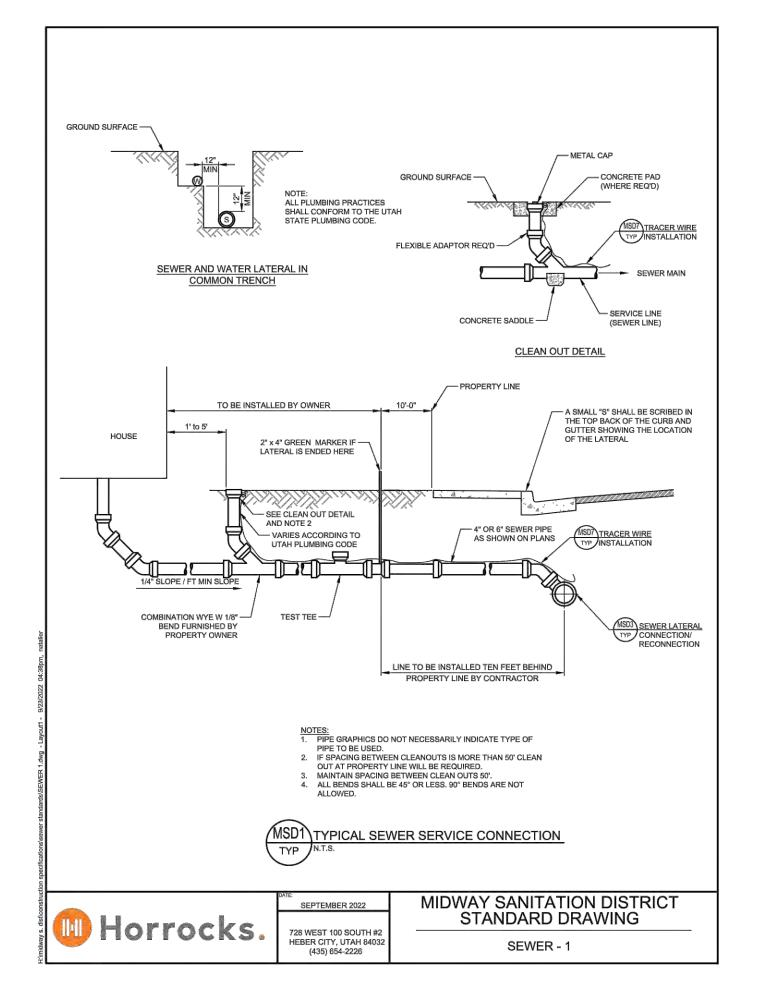
MIDWAY MEADOWS RANCH LLC WHITE ACRES PUD

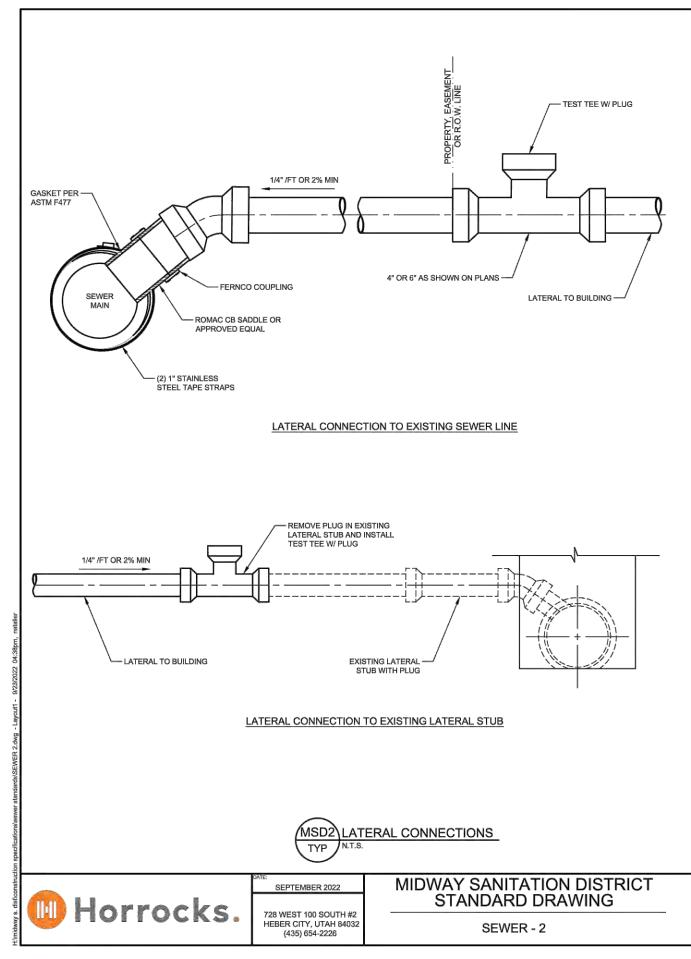
SEWER PLAN & PROFILE

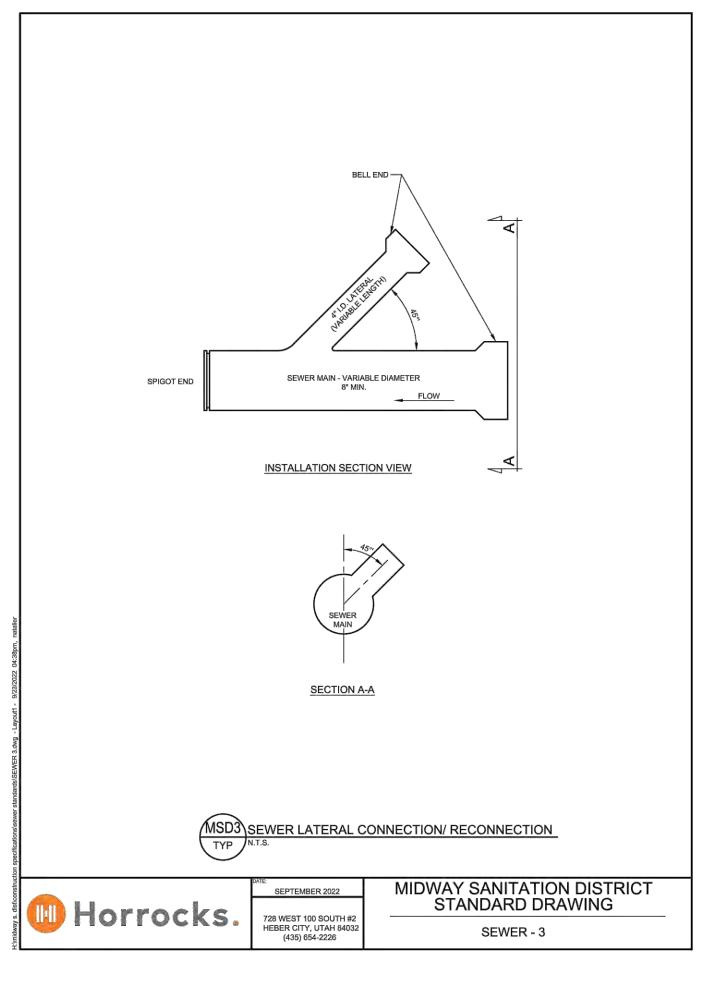


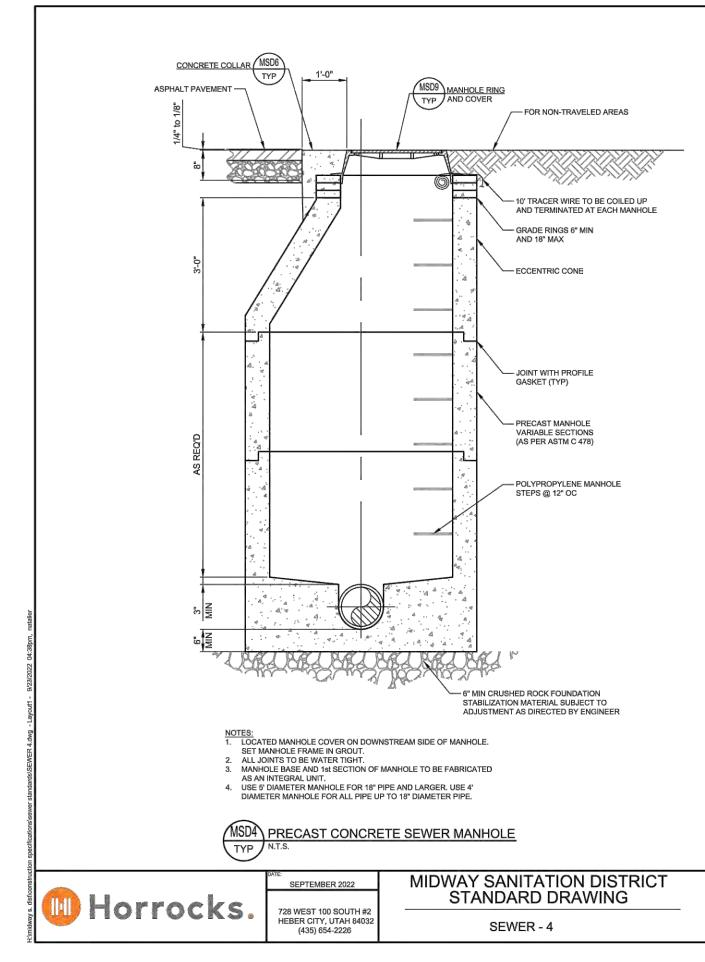
DRAWN BY: JNE REV:

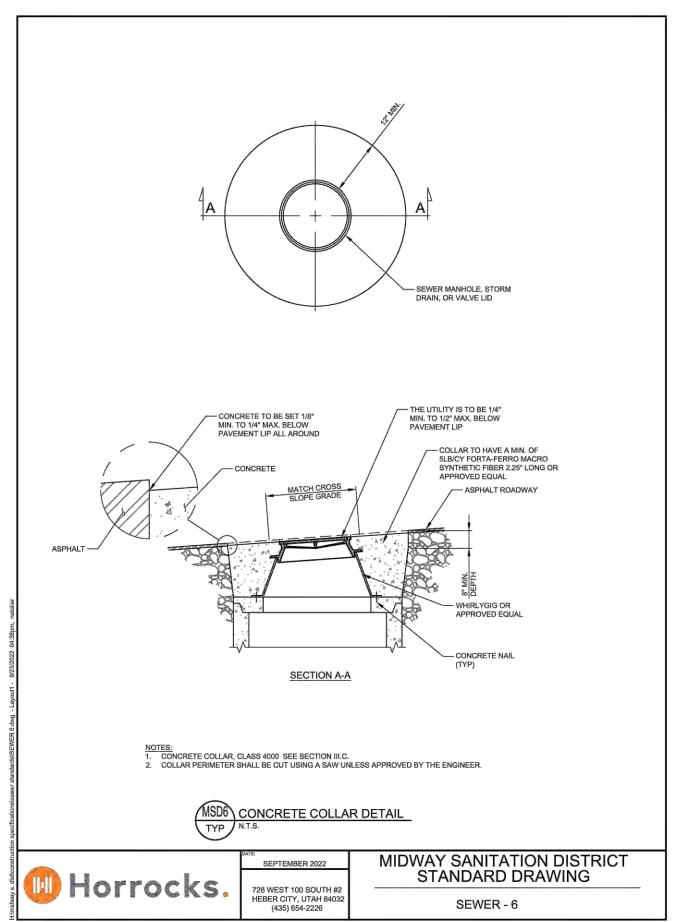
DESIGN BY: PDB DATE: 3 AUG 2023

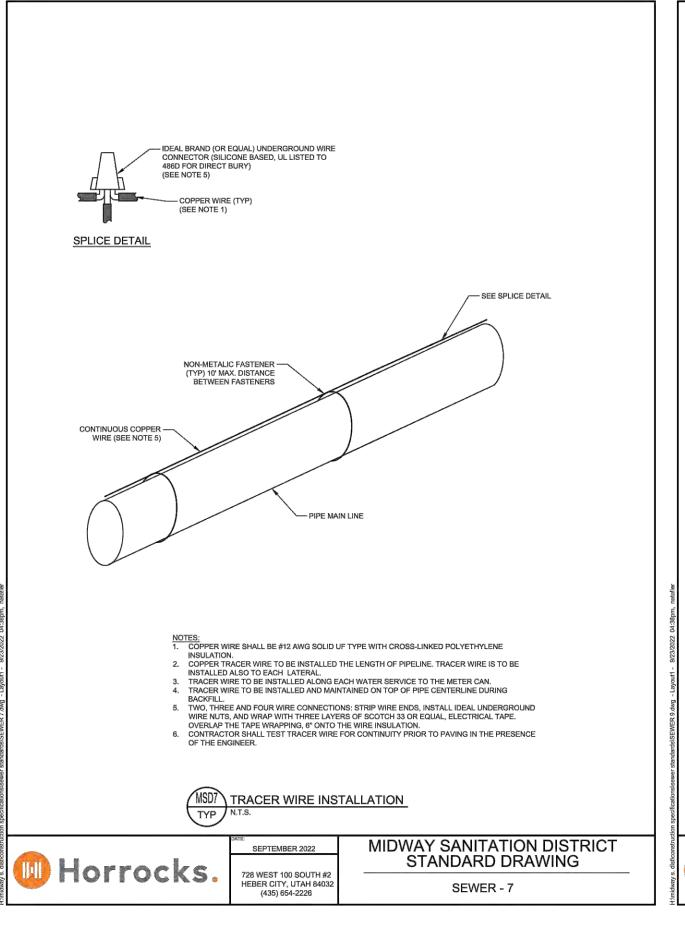


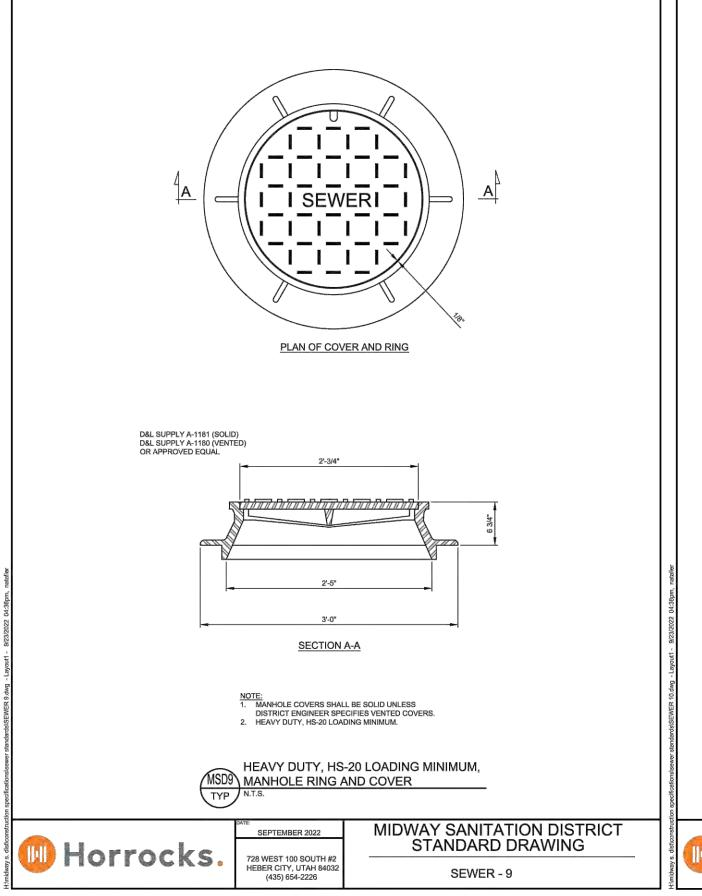


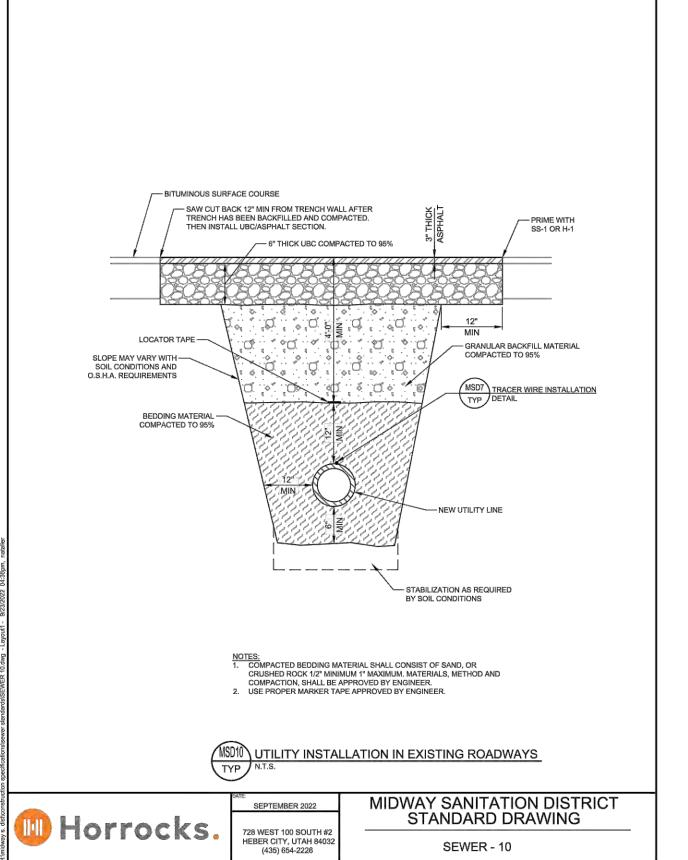














SEWER CONSTRUCTION DETAILS

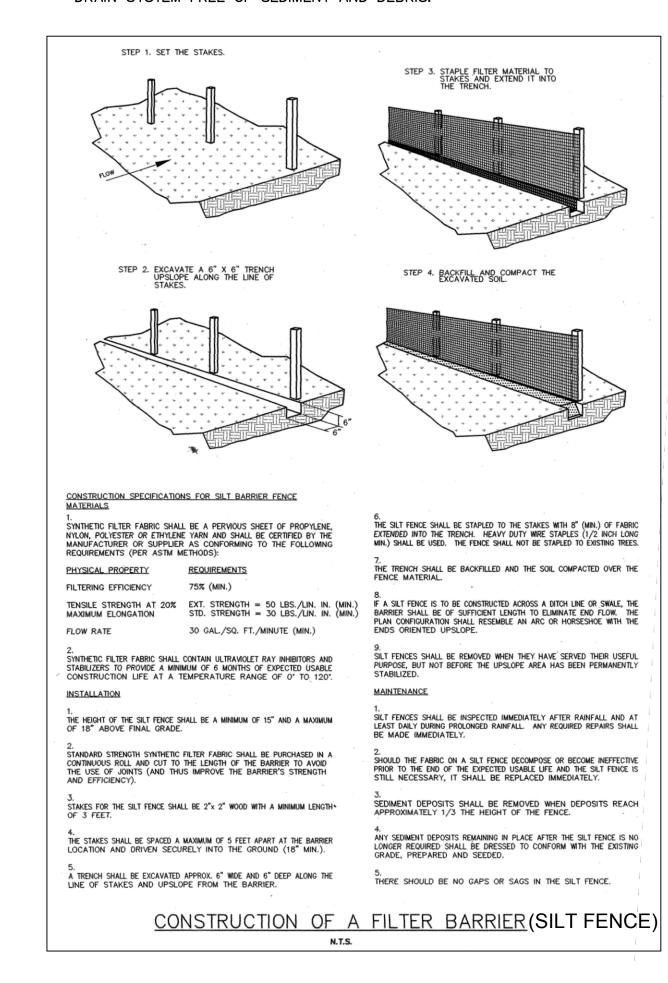


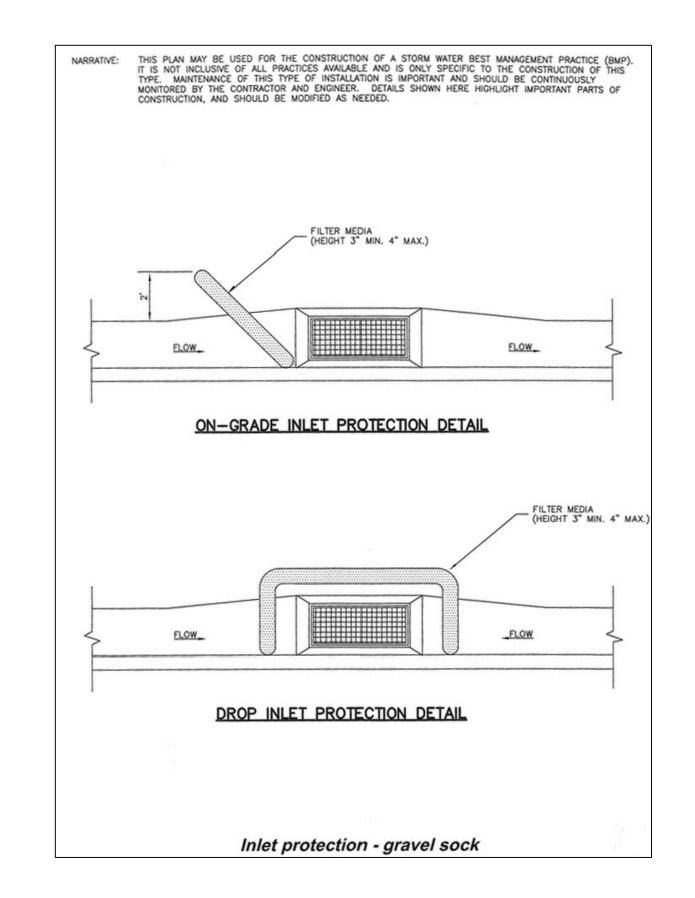
DESIGN BY: PDB DATE: 3 AUG 2023 REV:

th: X:\Midwg\\Whitaker - PUD\Final\

)23 SHE

EROSION CONTROL FOR STORM DRAIN SYSTEM
CONTRACTOR SHALL INSTALL EROSION CONTROL AT ALL CATCH BASINS
DURING CONSTRUCTION. EROSION CONTROL TO INCLUDE FILTER FABRIC
AND HAY BALES. CONTRACTOR SHALL PERIODICALLY REMOVE SEDIMENT
THAT COLLECTS AROUND THE CATCH BASINS AND SHALL KEEP THE STORM
DRAIN SYSTEM FREE OF SEDIMENT AND DEBRIS.





#### <u>LEGEND</u>

— EXSS — EXISTING SEWER——SS — PROPOSED SEWER

——EXW — EXISTING WATER

——W —— PROPOSED WATER

WM PROPOSED WATER METER

EXPIEXISTING PRESSURIZED IRRIGATIONPROPOSED PRESSURIZED IRRIGATION

--- EXSD --- EXISTING STORM DRAIN

SILT FENCE

INLET PROTECTION

EXISTING UTILITIES SHOWN ON PLANS ARE APPROXIMATE LOCATIONS. CONTRACTOR SHALL BE RESPONSIBLE FOR BLUE STAKING OF ALL ONSITE UTILITIES. CONTRACTOR SHALL NOTIFY ENGINEER OF DIFFERENCES BETWEEN BLUE STAKED LOCATIONS AND THOSE SHOWN ON THIS PLAN.

BLUE STAKE NOT

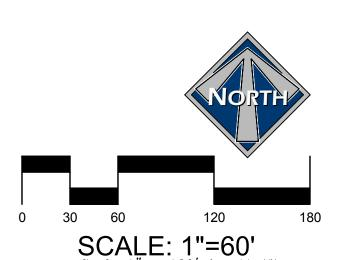
 LOCATION OF EXISTING UTILITIES SHOWN ON PLAN ARE APPROXIMATE AND MAY BE INCOMPLETE. CONTRACTOR IS RESPONSIBLE FOR BLUE STAKING OF UTILITIES.

THIS DOCUMENT IS INCOMPLETE AND IS RELEASED TEMPORARILY FOR INTERIM REVIEW ONLY. IT IS NOT INTENDED FOR CONSTRUCTION, BIDDING, OR PERMIT PURPOSES.

 PAUL D. BERG
 P.E.

 SERIAL NO. \_295595

 DATE: \_3 AUG 2023



Scale 1" = 120' for 11x17

MIDWAY MEADOWS RANCH LLC

WHITE ACRES PUD

**SWPPP** 



DESIGN BY: PDB DATE: 3 AUG 2023 REV:

онеет С